FIRE in Idaho

2002



Dedication

1982 - 2002

Employees of the State Fire Marshal's Office

John Boros - August 12, 1986 Barbara Nelson - April 20, 1988 Lee Bright - August 21, 2001

Idaho Firefighters lost during 2002*

Gerald J. Franz - 1987 Kevin A. Monroe - 1988 Posey Phillips - 1088 Bill Buttram - 1995 Josh Oliver - 1995

State of Idaho DEPARTMENT OF INSURANCE

DIRK KEMPTHORNE Governor

DIVISION OF STATE FIRE MARSHAL 700 West State Street, 3rd Floor P.O. Box 83720 Boise, Idaho 83720-0043 Phone (208(334-4250 FAX#(208)334-4398

MARY L. HARTUNG Director

MARK A. LARSON State Fire Marshal

July 1, 2003

Honorable Dirk Kempthorne Governor, State of Idaho Statehouse Boise. Id 83720

Dear Governor Kempthorne:

This report reflects the data submitted to this office for the year 2002. Through the diligent efforts of the reporting departments and my dedicated staff, I am proud to state these figures reflect activities that cover almost 95% of Idaho's population.

The report we present to you marks the 20th anniversary of the Division of the State Fire Marshal in the Department of Insurance. We have taken this opportunity to make statistical comparisons with our data from 1982 to 2002. The numbers show fire departments have expanded their services, work together more often and perform their tasks safely. The civilian death rate due to fire for 2002 is significantly lower than the national average.

The fire service in Idaho will respond to the challenge from the Department of Homeland Security to be better prepared for whatever the future brings. The leading role that you have given Idaho in the implementation of the National Fire Plan, with its emphasis on fire prevention, is sure to be reflected in more positive statistics in 2003 and in future years.

My entire staff and I remain dedicated to the fire service and the state of Idaho.

Respectfully submitted,

Mark Larson State Fire Marshal



Fire in Idaho 2002

Governor Dirk Kempthorne

Department of Insurance Mary L. Hartung, Director

Idaho State Fire Marshal Mark Larson

Mission Statement

The State Fire Marshal's Office participates in and coordinates an integrated statewide system designed to protect human life from fire and explosions through fire prevention and the investigation of fires. The program involves fire prevention activities, arson investigations, and the operation of various statistical systems, including the Idaho Fire Incident Reporting System (IFIRS). his report is a summary of the activities of the State Fire Marshal's Office and fire departments statewide. We thank those departments who took the time to record their activities on the National Fire Incident Reporting System (NFIRS), a standard format, for inclusion in this report.

Fire is a friend and an enemy. As a friend it cooks our food and heats our homes. As an enemy, it can destroy us, our loved ones, and everything we own. Only 12% of all incidents responded to by fire departments during 2002 were reported as fires. Although this is a low number, the consequences of unfriendly, uncontrolled fires are devastating. Last year Idaho's fire deaths were 8.2 per million population while the national average was considerably higher at 13.4. Based on the dollar losses reported to this office, we conservatively estimate over \$28,987,921 of property lost in Idaho due to fire.

The State Fire Marshal's Office works to ensure that public buildings are safe and helps local authorities in code enforcement and investigation of fire causes. Through data collection, we provide a service to the community as well as fire officials on frequency, causes, locations, and types of incidents.

Visit the Idaho State Fire Marshal's website at http://www.doi.state.id.us/sfm/firemars.aspx



Table of Contents

PART I-STATE FIRE MARSHAL DIVISION

Then and Now	. 2
Organizational Chart	. 5
Fire Prevention	. 6
Fire and Arson Investigations	. 8

PARTII-SUMMARYSTATISTICS

All Incident Summary

Incident Summary	
Top 10 by Incident Type	
Top 10 by Time, Month, Day	
Emergency Service Personnel Costs/Actions Taken	
All Fires by Property Type	
Ignition - Top 5	
Emergency Medical Services	
Juvenile Firesetters	
Wildland Fires	19

Structure/ResidentialFires

By Property Type/Structure Loss	
Automatic Extinguishing System	
Smoke and Heat Detector Use	
Residential Fires by Area	
5	

Casualties

Firefighter Injuries	24
Civilian Injuries and Fatalities	26

PART III - PARTICIPANTS

Fire Department Activity Report
Glossary



State Fire Marshal Activity Reports



Front row: Shirley Carnahan, Glenn Lauper, Ruby Andridge 2nd row: Terry Edwards, Jim Macklin, Scott Buck 3rd row: Mark Larson, Don Dillard, and Richard Hahn

This section is compiled from reports by employees of the Idaho State Fire Marshal's Office.



Idaho State Fire Marshals 1982-2002



William A. (Bill) Wallis First State Fire Marshal 7/19/82 - 12/10/88 (Retired)



Lee Bright 12/11/88 - 7/24/95 (Retired - Deceased)



Don McCoy 7/30/95 - 10/31/01 (Retired)



Mark Larson 12/14/01 - Present



Fire in Idaho 2002

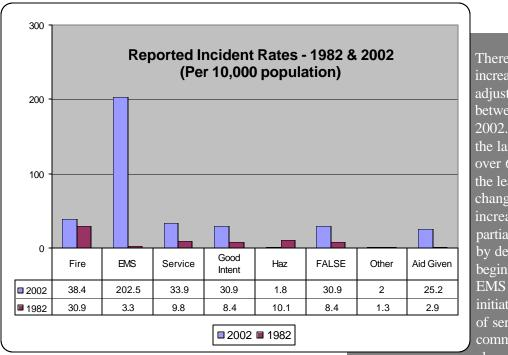
_

The original staff of seven increased to nine in 1987 and remains the same today even though the workload has increased due to legislative changes and population growth.

The number of incidents processed through the Idaho Fire Incident Reporting System (IFIRS) has increased 400% while the number of reporting departments increased only 11%. Fires have increased 24% but the greatest change is in Emergency Medical Services with a 6,000% increase. Over the past 20 years, the role of the fire department has changed to include all emergency services. The NFIRS Version 5 addresses that change by recording all of the activities fire departments provide for their communities.

Summary of Incidents

	<u>2002</u>	<u>1982</u>
Total Calls	49,748	6,798
Fires	5,144	3,007
EMS/Rescue	27,164	317
Service	2,177	313
Good Intent	4,551	952
Haz Cond	2,921	980
False	4,139	819
Unclass/Other	269	127
Mutual Aid Given	3,383	283
Fires		
	<u>2002</u>	<u>1982</u>
Total Fires	5,126	3,007
Structure	1,444	1,270
Outside	2,737	178
Vehicle	945	496



There was a 400% increase in population adjusted incident rates between 1982 and 2002. EMS showed the largest increase of over 6,000% and fires the least percentage change of 24%. The increase in EMS can partially be explained by departments either beginning to report EMS activities or initiating these types of services in their communities. The change in the fire

picture requires further analysis.

Idaho Population

1982 - 973,719 2002 - 1,341,131

Departments

1982 – 212 with 54 reporting 25% 2002 – 238 with 147 reporting 62% (92% of population)

Fire in Idaho 2002

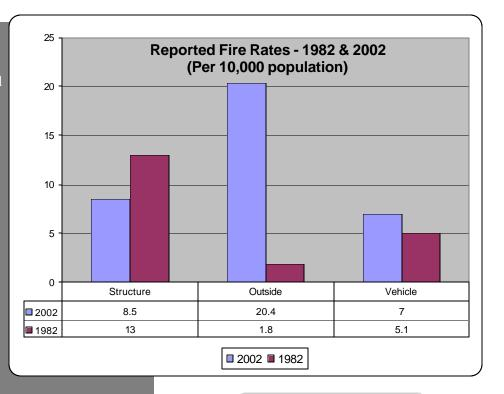
Casualty Summary

	<u>2002</u>	<u>1982</u>
Civilian Injuries	59	45
Civilian Deaths	10	8
Firefighter Injuries	38	46
Firefighter Deaths	0	0



Then and Now

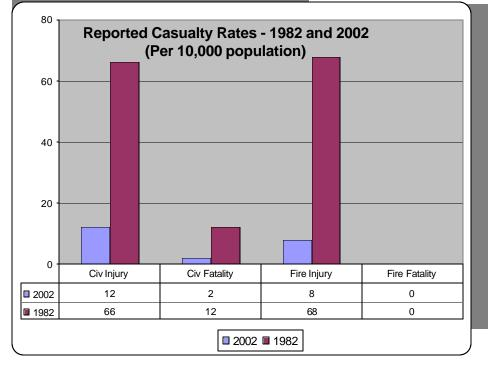
There was an adjusted fire rate increase of 24% between 1982 and 2002. However, the adjusted Structure Fire rate actually decreased by 34% but Outside and Vehicle Fire rates increased by over 1,000% and 38% respectively. The lower number of structure fires can be directly attributed to good prevention, inspection and code enforcement strategies. Based on the established fire trends from 1982 to 2002. these efforts have



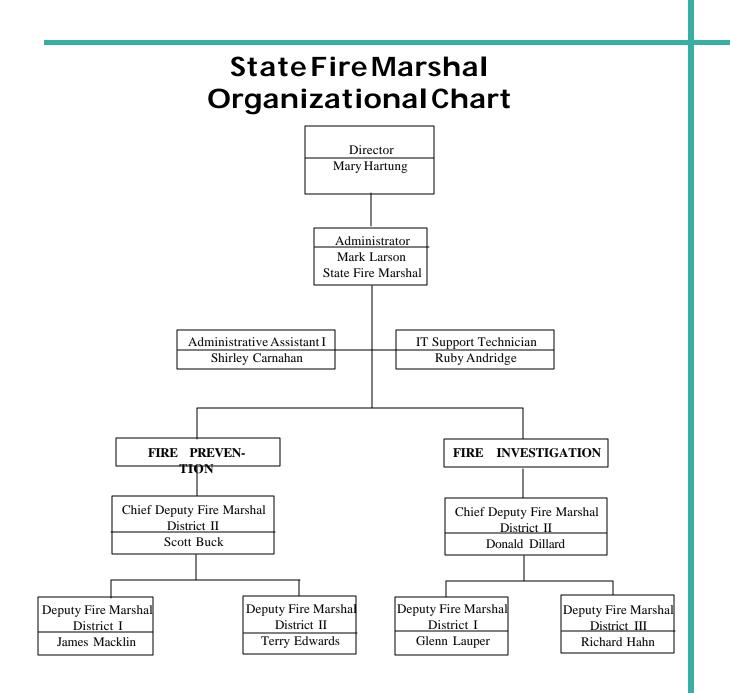
reduced structure fire incidents in Idaho by over 600 with a cost savings of over \$13.8 million.

Top Fire Cause

2002	Cooking	11%
1982	Cooking	21%



Injury and deaths per 10,000 incidents were lower by 80% for civilian and firefighter injury and death rates in 2002 as compared to 1982. Since most injuries and fatalities occur in structure fires, this reduction again can be attributed to the efforts of fire prevention activitites at the local, state and national level.



Advisory Board for the Year 2002

Ben Estes, Pocatello FD Lynn Borders, Kootenai County Fire & Rescue Doug Brown, Caldwell FD Renn Ross, Boise FD Ron Clark, Twin Falls FD Jeff Welch, Northern Lakes FPD Steve Cooper, Lewiston FD Bruce Allcott, Caldwell FD Bart Lassman, Wood River Fire & Rescue Kevin Quick, Pocatello FD E. Dean Ellis, Idaho Falls FD Mike Sheets, Idaho Falls, FD Dave Hanneman, Boise FD Martin Knoelk, North Ada County Fire & Rescue Kevin Courtney, Star FD

Fire Prevention

District I Jim Macklin (home/office) Lewiston, ID 83501 208-799-5024

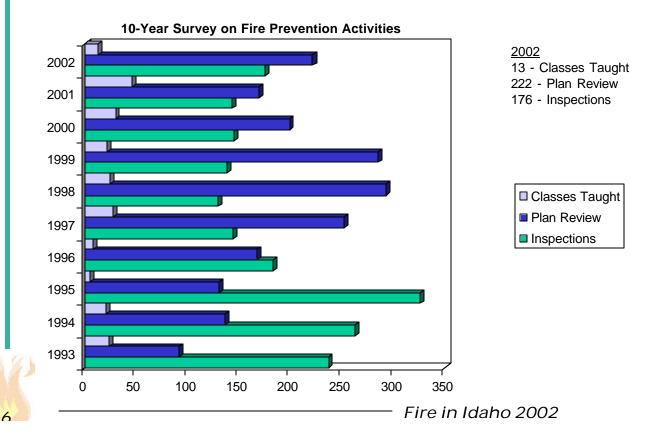
District II Scott Buck 700 W. State Street Boise, ID 83720-0043 208-334-4370 District III Terry Edwards 1820 E 17th St, Suite 365 Idaho Falls, ID 83404 208-525-7022

Fire Prevention deputies provide a statewide program for fire prevention through the inspection of buildings, review of new construction plans, fire cause and origin determination and fire code training to certify fire inspectors. Plan reviews are conducted on all state buildings as per the Governor's Executive Order 99.6.

The deputies are responsible for providing training and testing for certification in the application of the state-adopted fire codes. This ensures consistency in interpretation and application of the fire code throughout the state of Idaho.



Submitted by Coeur d'Alene Fire Department



Certification and Licensing

Rule 18.01.43 - Fire Inspector Certification

This rule ensures that fire inspectors met minimum standards. Applicants must complete a 24-hour International Fire Code class and pass an examination. Initial certification must be renewed on an annual basis.

Fire Inspector Certifications-599

Rule 18.01.49 - Fire Protection Sprinkler License

This rule sets standards and ensures the competency of sprinkler companies that operate in Idaho. Company owners must meet minimum qualifications and test to be licensed. Fire protection sprinkler fitters can choose to be licensed by meeting minimum qualifications and testing.

> Fire Prevention Sprinkler Contractors –47 Fire Prevention Sprinkler Fitters –43 Fire Prevention Sprinkler Plans Reviewed –225 Fire Prevention Sprinkler Inspections - 317

Idaho Code Section 39-2603 - Fireworks Wholesale or Import License

This statute sets the standards for the issuance of fireworks wholesale and import licenses.

Fireworks Wholesalers/Importers - 24

Idaho Fire Incident Reporting System

How do we manage the increase of 400% in recorded incidents in the past 20 years?

As incident reporting has gone from paper to computers more departments are submitting their data electronically. Incident reporting software helps identify errors before they are released to the state. Validation at the state level assures quality, timely reports to the U.S. Fire Administration (U.S.F.A.). The U.S.F.A. is now under the Department of Homeland Security. We are encouraged to submit our data in a timely manner for early detection of problem areas. Fire and emergency personnel are still the first responders and this information can make a difference to our nation's security.

Participation in IFIRS decreased by 5% from 2001. The decline is due to: (1) newly organized departments added to our database before they became fully operational and ready to participate, and (2) more participating departments merged to form districts. The forming of new departments is the result of a growing population and the services they provide. Federal and state grants give preference to IFIRS participants.



Fire and Arson Investigations

District I

Glenn Lauper 2005 Ironwood Parkway #143 Coeur d'Alene, ID 83814 Telephone: 208-769-1447

District II

Don Dillard 700 W. State Street Boise, ID 83720-0043 208-334-4370

District III

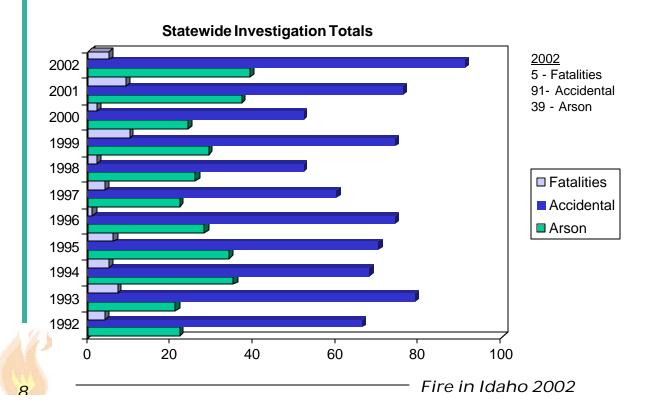
Richard Hahn 1820 E 17th St, Suite 365 Idaho Falls, ID 83404 208-525-7022

In addition to serving the local fire and law enforcement agencies with their fire investigations, this section has the responsibility to assist any follow-up investigations in the prosecution of arson and to provide expert witnesses.

The investigation of fires requires ongoing training to keep up to date with new investigative techniques and technology. Investigators have attended extensive courses in Detective/ Investigator Training, Crime Scene Technology and Interviewing/Interrogation. This training gives valuable assistance in investigating and prosecuting arson fires.

Statistics indicate that we need to increase our efforts in making an accurate investigation of the origin and cause of the fires occurring in our state. This office can provide assistance when the cause of a fire is undetermined or suspicious. Arson prosecution requires an accurate fire investigation and a joint effort of all agencies with the support of the State Fire Marshal's Office.





PARTII

Summary Statistics

The following is a compilation of data received from Idaho fire departments. Consistency in numbers varies from module to module due to converted or incomplete data from one module to the next. In some cases percentages were used to show trends. Statistical fire summations do not include mutual aid given as that would be a duplication of numbers since more than one department may respond to onc incident. It is important to include mutual aid given in summary data as these numbers represent the actual calls to which each department responded.

2002 Incident Picture at a Glance

FIRES – Down 14%

Structure Fires – down18% Fire deaths – down 23% Fire injuries – down 7% Property damage – down 5%

NON-FIRE INCIDENTS – Up 6%

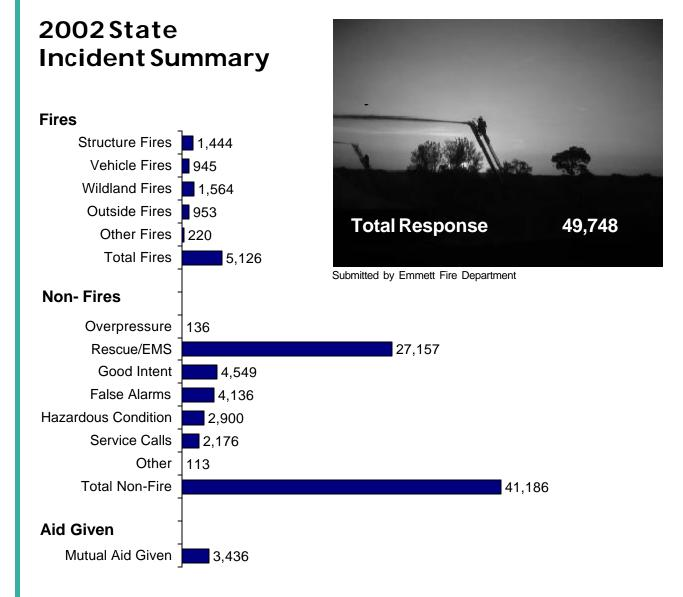
EMS – up 5% False Alarms up – 5% Hazardous Condition – up 20% Service Calls – up 5% Good Intent – up 4% Total of All Incidents Reported – up 7% from 2001



Submitted by Wilderness Ranch Fire Department - Robie Creek Cafe

Fire in Idaho 2002





Total Incidents by Type Including Mutual Aid Given

		Resp					Civ	Civ	FS	FS
	#	Time	Duration	Staffing	Apparatus	\$Loss	Inj	Fatal	Injury	Fatal
Fire	6,001	0:07	1:19	7.0	2.7	\$29,223,521	59	10	28	0
Overpressure	141	0:05	0:32	7.3	2.8	\$5,920	0	0	0	0
EMS	28,842	0:06	0:33	3.1	1.3	\$1,028,600	27	9	8	0
Hazard	3,019	0:07	0:52	4.6	1.7	\$286,356	5	0	1	0
Service	2,259	0:08	0:42	3.9	1.5	\$52,400	2	0	0	0
Good Intent	4,937	0:06	0:18	4.4	1.7	\$23,470	0	0	0	0
False	4,398	0:05	0:20	6.6	2.8	\$15,000	0	0	1	0
Weather	19	0:08	1:05	7.4	2.0	\$2,000	0	0	0	0
Other	124	0:07	1:26	3.5	1.7	\$0	0	0	0	0
Unknown	8	0:08	0:13	2.5	1.1	\$0	0	0	0	0



Top 10 by Incident Type

Fire

		Resp					Civ	Civ	FS	FS
	#	Time	Duration	Staffing	Apparatus	\$Loss	Inj	Fatal	Injury	Fatal
Building	767	0:06	2:18	11.4	4.5	\$16,691,680	30	7	21	0
Vehicle	590	0:05	0:43	5.3	2.2	\$868,117	3	0	2	0
Brush, or brush and grass	509	0:08	1:03	7.0	2.7	\$66,700	0	0	0	0
Grass fire	491	0:07	0:47	5.8	2.3	\$11,900	0	0	0	0
Natural vegetation, other	350	0:07	0:52	6.9	2.7	\$191,571	0	0	1	0
Outside rubbish	302	0:06	0:39	5.2	1.9	\$3,960	0	0	0	0
Fire, other	222	0:08	0:39	5.6	2.3	\$1,054,398	4	0	0	0
Structure, other	219	0:06	1:49	11.8	5.0	\$6,114,408	10	0	3	0
Outside rubbish, other	216	0:07	0:43	5.7	1.9	\$10,706	0	0	0	0
Mobile property, other	202	0:07	0:53	6.9	2.2	\$661,172	0	0	0	0

EMS

		Resp					Civ	Civ	FS	FS
	#	Time	Duration	Staffing	Apparatus	\$Loss	Inj	Fatal	Injury	Fatal
EMS call	12979	0:05	0:26	2.6	1.0	\$0	10	5	4	0
EMS, other	6683	0:07	0:44	4.1	2.0	\$0	1	0	1	0
Medical assist, assist EMS crew	2642	0:05	0:29	2.7	1.0	\$62,500	1	1	0	0
Rescue, EMS call, other	2163	0:05	0:33	2.8	1.1	\$0	0	0	0	0
Vehicle accident with injuries	1867	0:05	0:30	3.5	1.3	\$308,000	5	0	3	0
Motor vehicle/pedestrian accident	238	0:04	0:23	3.0	1.1	\$0	0	0	0	0
Extrication of victim(s) from vehicle	234	0:08	1:06	7.2	2.5	\$501,500	10	3	0	0
Rescue or EMS standby	124	0:08	1:17	4.4	4.4	\$156,000	0	0	0	0
Lock-in (if lock out)	92	0:06	0:20	3.6	1.3	\$0	0	0	0	0
Extrication, rescue, other	68	0:07	0:55	7.4	2.4	\$0	0	0	0	0

Good Intent

		Resp					Civ	Civ	FS	FS
	#	Time	Duration	Staffing	Apparatus	\$Loss	Inj	Fatal	Injury	Fatal
Canceled en route	2126	0:06	0:10	3.7	1.3	\$2,000	0	0	0	0
Good Intent, other	760	0:06	0:24	4.5	1.8	\$7,500	0	0	0	0
Controlled burning	570	0:08	0:29	4.7	1.8	\$850	0	0	0	0
Smoke scare	519	0:05	0:23	6.8	2.7	\$12,000	0	0	0	0
Hazmat release investigation	151	0:07	0:31	3.9	1.6	\$20	0	0	0	0
Steam, vapor, fog	142	0:05	0:17	6.0	2.2	\$1,000	0	0	0	0
Steam, other	70	0:05	0:17	6.2	2.3	\$100	0	0	0	0
Wrong location	67	0:07	0:24	4.9	2.0	\$0	0	0	0	0
Vicinity alarm	55	0:05	0:21	4.7	2.1	\$0	0	0	0	0
EMS call	53	0:06	0:20	3.8	1.1	\$0	0	0	0	0



Hazardous


		Resp					Civ	Civ	FS	FS
	#	Time	Duration	Staffing	Apparatus	\$Loss	Inj	Fatal	Injury	Fatal
Vehicle acc, cleanup	865	0:06	0:32	3.9	1.3	\$113,800	5	0	0	0
Gas leak	289	0:06	0:38	5.1	1.9	\$550	0	0	0	0
Power line down	253	0:07	0:49	4.5	1.5	\$11,500	0	0	0	0
Hazardous condition, other	195	0:08	1:15	4.6	1.7	\$1,000	0	0	0	0
Flammable gas/liquid	183	0:07	0:53	5.3	1.5	\$0	0	0	0	0
Gasoline	179	0:07	0:55	4.7	1.6	\$112,710	0	0	0	0
Aircraft standby	175	0:08	1:31	4.3	1.8	\$10,000	0	0	0	0
Electrical	174	0:05	0:33	6.1	2.4	\$4,540	0	0	0	0
Arcing, shorted electrical equipment	160	0:06	0:29	4.9	1.7	\$2,100	0	0	1	0
Combustible liquid spill	72	0:09	0:56	4.2	1.8	\$21,200	0	0	0	0

Service

	ш	Resp	Duration	Ctoffin a	A = = = = = = = = = = =	¢L	Civ	Civ	FS	FS
	#	Time	Duration	Staffing	Apparatus	\$Loss	lnj	Fatal	Injury	Fatal
Unauthorized burning	484	0:08	0:24	3.7	1.4	\$0	0	0	0	0
Assist police/other gov agency	296	0:13	1:31	4.7	1.6	\$30,000	2	0	0	0
Smoke or odor removal	290	0:05	0:28	6.0	2.3	\$12,800	0	0	0	0
Assist invalid	251	0:06	0:23	3.2	1.1	\$0	0	0	0	0
Service call, other	207	0:06	0:29	3.5	1.3	\$0	0	0	0	0
Public service	172	0:07	0:32	3.2	1.1	\$0	0	0	0	0
Public service assistance, other	137	0:06	0:46	2.9	1.1	\$600	0	0	0	0
Person in distress, other	92	0:05	0:18	2.8	1.0	\$0	0	0	0	0
Lock out	51	0:05	0:20	3.0	1.2	\$0	0	0	0	0
Police matter	46	0:09	0:57	3.1	1.2	\$0	0	0	0	0

False Alarm

		Resp					Civ	Civ	FS	FS
	#	Time	Duration	Staffing	Apparatus	\$Loss	Inj	Fatal	Injury	Fatal
False alarm	789	0:05	0:17	5.5	2.4	\$0	0	0	0	0
Smoke detector activation	491	0:05	0:17	7.1	3.1	\$0	0	0	0	0
System malfunction	465	0:05	0:22	7.3	3.2	\$0	0	0	0	0
Alarm sounded, no fire	444	0:04	0:22	7.1	3.0	\$0	0	0	0	0
Smoke detector activation	442	0:05	0:22	6.9	2.8	\$0	0	0	0	0
Unintentional alarm	433	0:04	0:15	6.6	3.1	\$0	0	0	0	0
Malfunction alarm	348	0:05	0:26	7.5	2.9	\$0	0	0	1	1
Detector, no fire	223	0:04	0:17	6.9	3.2	\$0	0	0	0	0
Malicious	103	0:04	0:18	7.7	3.5	\$0	0	0	0	0
Sprinkler activation, no fire	64	0:04	0:25	8.1	3.3	\$0	0	0	0	0



Incidents by Time, Month and Day (Including Mutual Aid Given)

By Time

		Resp					Civ	Civ	FS
	#	Time	Duration	Staffing	Apparatus	\$Loss	Inj	Fatal	Injury
12 am - 4 am	4,513	0:07	0:45	4.0	1.6	\$4,836,498	11	2	5
4 am - 8 am	4,287	0:07	0:38	4.1	1.7	\$2,923,495	9	3	3
8 am - 12 pm	9,444	0:06	0:38	4.0	1.6	\$5,865,889	11	4	9
12pm - 4 pm	11,491	0:06	0:36	4.1	1.7	\$5,698,712	19	4	6
4 pm - 8 pm	11,574	0:06	0:35	4.3	1.7	\$5,186,739	26	5	10
8 pm - 12 am	8,439	0:06	0:38	4.2	1.6	\$6,125,934	17	1	5
Total/Average	49,748	0:06	0:38	4.1	1.7	\$30,637,267	93	19	38

By Month

		Resp					Civ	Civ	FS
	#	Time	Duration	Staffing	Apparatus	\$Loss	Inj	Fatal	Injury
Jan	3,772	0:06	0:34	3.8	1.5	\$1,421,536	6	2	1
Feb	3,546	0:06	0:34	3.8	1.4	\$4,729,620	9	1	5
Mar	4,132	0:06	0:37	3.9	1.5	\$2,660,866	7	1	1
Apr	4,186	0:06	0:37	3.9	1.5	\$2,724,329	6	0	4
May	4,094	0:06	0:37	3.9	1.6	\$3,033,740	9	5	6
Jun	4,214	0:06	0:38	4.3	1.8	\$2,354,227	13	2	6
Jul	5,107	0:07	0:45	4.4	1.9	\$2,990,469	6	2	6
Aug	4,490	0:07	0:41	4.3	1.8	\$2,172,409	8	1	5
Sep	3,995	0:06	0:37	4.2	1.7	\$1,784,416	11	2	1
Oct	4,258	0:06	0:36	4.4	1.8	\$3,080,541	6	1	0
Nov	3,945	0:06	0:35	4.3	1.7	\$2,449,241	6	2	1
Dec	4,009	0:06	0:36	4.2	1.7	\$1,235,873	6	0	2
Total/Average	49,748	0:06	0:38	4.1	1.7	\$30,637,267	93	19	38

By Day

		Resp					Civ	Civ	FS
	#	Time	Duration	Staffing	Apparatus	\$Loss	Inj	Fatal	Injury
Sun	6,517	0:06	0:40	4.0	1.6	\$4,215,227	19	2	7
Mon	7,106	0:06	0:37	4.1	1.6	\$3,379,824	7	1	2
Tue	7,099	0:06	0:37	4.2	1.7	\$6,266,171	16	5	9
Wed	6,958	0:06	0:37	4.2	1.7	\$3,768,048	9	2	3
Thu	7,345	0:06	0:38	4.2	1.7	\$5,972,875	16	0	5
Fri	7,457	0:06	0:37	4.1	1.7	\$2,965,024	11	6	6
Sat	7,266	0:06	0:38	4.0	1.6	\$4,070,098	15	3	6
Total/Average	49,748	0:06	0:38	4.1	1.7	\$30,637,267	93	19	38






Emergency Services Personnel Costs/Actions Taken

Firefighter Cost by Incident Type*

	.,	D	0. "		Staff	Арр		App	Total	Total 2002	Total Staff	Total App
	#	Duration	Staffing	Apparatus	Hrs/Inc	hrs/Inc	\$/Inc	\$/Inc	Cost/Inc	Cost	Hrs	Hrs
Fire	6,001	1:19	7.0	2.7	9.2	3.6	\$175	\$363	\$538	\$3,228,280	55,631	21,448
Overpressure	141	0:32	7.3	2.8	3.9	1.5	\$73	\$153	\$226	\$31,877	548	212
EMS	28,842	0:33	3.1	1.3	1.7	0.7	\$32	\$72	\$104	\$3,010,580	48,517	20,478
Hazard	3,019	0:52	4.6	1.7	4.0	1.5	\$76	\$149	\$225	\$679,371	12,060	4,389
Service	2,259	0:42	3.9	1.5	2.8	1.0	\$52	\$104	\$156	\$353,345	6,221	2,305
Good Intent	4,937	0:18	4.4	1.7	1.3	0.5	\$25	\$51	\$76	\$377,025	6,533	2,479
False	4,398	0:20	6.6	2.8	2.2	0.9	\$41	\$95	\$136	\$597,987	9,629	4,128
Weather	19	1:05	7.4	2.0	7.6	2.1	\$145	\$210	\$355	\$6,752	153	41
Other	124	1:26	3.5	1.7	1.5	0.7	\$28	\$72	\$101	\$12,485	613	294
Unknown	8	0:13	2.5	1.1	0.6	0.2	\$10	\$25	\$36	\$286	4	2
Grand Total	49,748									\$8,297,989	139,909	55,777

*Figures based on 2002 Fire Service Organization Rates supplied by the Idaho Department of Lands using \$19/hour staff and \$102/hour equipment estimates.





Submitted by Idaho Falls Fire Department - BMC West Fire

Firefighter Primary Actions Taken

		Resp					Civ	Civ	FS
	%	Time	Duration	Staffing	Apparatus	\$Loss	Injury	Fatal	Injury
Provide first aid & check for injuries	33.5%	0:07	0:43	4.3	2.1	\$62,792	2	0	0
Investigate	19.6%	0:06	0:57	6.5	2.5	\$2,439,087	2	1	2
Transport person	15.3%	0:06	0:33	4.5	2.0	\$0	0	0	1
Salvage & overhaul	9.0%	0:07	2:17	10.3	4.1	\$6,643,901	11	1	10
Provide basic life support (BLS)	5.5%	0:08	1:07	4.2	1.8	\$0	2	3	0
Restore fire alarm system	4.5%	0:04	0:21	9.5	4.2	\$0	0	0	0
Provide manpower	4.1%	0:11	1:26	5.7	3.0	\$130,221	2	0	0
Standby	2.9%	0:09	1:11	5.3	3.3	\$307,615	2	0	0
Ventilate	2.9%	0:04	0:58	10.5	3.3	\$484,175	7	0	2
Control traffic	2.8%	0:08	1:09	6.9	2.5	\$109,500	0	0	0
Total/Average	100.0%	0:07	0:57	5.9	2.5	\$10,177,291	28	5	15

All Fires by Property Type

(No Mutual Aid Given)



Residential - 1,462 (single-family dwellings, apartments, mobile homes, hotels, motels, etc.)



Public and Mercantile - 322 (stores, restaurants, institutions, churches, public facilities, education, offices, etc.)



Industrial and Other Buildings - 540 (basic industry, manufacturing, residential garage, storage, vacant, under construction, unknown)



Outside and Other - 2,618 (dumpster, trash, wildland, grass, trees, etc.)

Fires by Property Type

			Resp							
	#	%	Time	Duration	Staffing	Apparatus	\$Loss	Civ Inj	Civ Fatal	FS Injury
Outside	2,618	51%	0:07	0:54	6.2	2.4	\$2,690,149	4	2	3
Residential	1,462	29%	0:06	1:24	9.1	3.5	\$15,591,801	46	8	22
Industrial/Manfacturing	540	11%	0:08	2:08	8.7	3.3	\$5,393,372	3	0	3
Public and Mercantile	322	6%	0:04	1:15	7.4	2.9	\$5,205,018	6	0	0
Other	184	4%	0:09	0:49	5.4	1.8	\$107,581	0	0	0
Total/Average	5,126	100%	0:07	1:12	7.4	2.8	\$28,987,921	59	10	28

Ignition (Top 5)

Cause of Ignition

The "Cause of Ignition" is the result of a heat source igniting a combustible material. It could be the result of a deliberate act, mechanical failure or an act of nature. "Intentional" is the deliberate misuse of heat source or fires of an incendiary nature. "Unintentional" is accidental or careless or reckless acts.

	Fires	%	Civilian Injuries	Civilian Fatalities		#Bldg	#Res	#Acres
Unintentional	1,491	41.2%	37	8	\$10,522,955	450	1,656	341
Cause undetermined after investigation	739	20.4%	1	1	\$4,589,148	81	181	237
Failure of equipment or heat source	580	16.0%	7	0	\$5,681,739	114	426	60
Intentional	335	9.3%	2	0	\$2,047,137	43	223	129
Causes under investigation	194	5.4%	9	0	\$3,150,160	113	299	5,156

Heat Source

The "Heat Source" is what ignited the "Item First Ignited" to cause the fire.

	Fires	%	Civilian Injuries	Civilian Fatalities	\$Loss	#Bldg	#Res	#Acres
Undetermined	1,120	30.9%	10	3	\$8,444,225	208	414	5,417
Radiated, conducted heat from op equip	302	8.3%	10	0	\$2,083,985	98	882	13
Arcing	290	8.0%	7	0	\$2,346,625	74	242	3
Heat from powered equipment, other	224	6.2%	1	1	\$1,962,988	63	291	2
Match	186	5.1%	1	0	\$227,420	23	71	131

Item First Ignited

The "Item First Ignited" by the "Heat Source."

	Fires	%	Civilian Injuries	Civilian Fatalities	\$Loss	#Bldg	#Res	#Acres
Light Vegetation - not crop, incl grass	762	21.1%	0	0	\$729,824	28	131	1,057
Undetermined	753	20.8%	14	2	\$5,170,501	192	279	505,066
Electrical wire, cable insulation	247	6.8%	2	0	\$1,845,075	47	130	0
Item first ignited, other	195	5.4%	2	0	\$478,821	48	300	516
Rubbish, trash or waste	123	3.4%	0	0	\$428,168	22	59	5

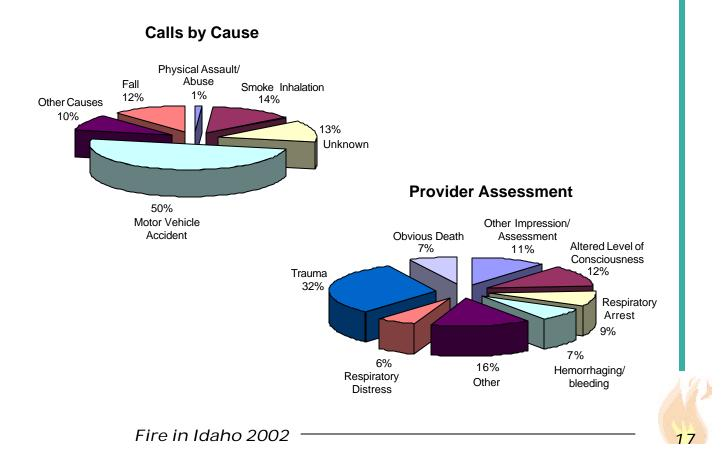
Emergency Medical Systems

This optional module collects detailed information on activities fire departments perform at the emergency scene. They reported 27,157 or 59% of all calls as EMS. Nine fire departments included the EMS module for a total of 5,637 incidents.

The main causes of these reported EMS calls were motor vehicle accidents. Over half of these calls (55%) did not require treatment at the scene. July and October were the busiest months and May had the fewest calls. Most calls were received between 4 and 8 p.m.; over half of all calls went to residences. An equal number of injured persons were male and female. Calls involving ages 60-100 were 34% of the total by age.



Department personnel provide a level of care ranging from first responder and EMT-B (Basic) to EMT-P (Paramedic). These men and women are required to make instant decisions based on their initial assessment at the scene. There was a need for a paramedic in over 90% of calls in the EMS incidents reported. If treatment was given at the scene, there were at least two procedures provided. The top procedures given were spinal immobilization and oxygen therapy. Twenty-two percent did not require transport and 60% were transported to an emergency care facility by other means.

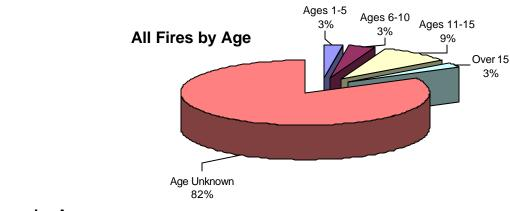


Juvenile Firesetters - 152

Juveniles set 152 fires in 2002. Out of the 20 incidents where the ages of juveniles were identified, the majority were under the age of 13. The main area of origin is outdoors. There was no increase in juvenile firesetters between single parent and two-parent families. There were more fires set on Sunday than any day of the week (18.7%). The month of May had the most juvenile set fires and December had the least. Most fires occurred (25.8%) between 4:00 p.m to 8:00 p.m., latchkey time.

Fifty-six fires (48%) were intentionally set. Cigarette lighters and matches were the main heat sources identified. For the intentionally set fires the ages range from 5 to 17. One incident involved three 5 year-olds using cigarette lighters to light newspapers.

Although there is a federal law that requires cigarette lighters to be child-resistent, these findings show that children are still using lighters to start fires. The fire service has identified many novelty-type lighters available that do not meet federal standards.



Heat Source by Age

Less than 5 years old	Ages 5-10	Ages 11-12	Ages 13-17
Cigarette lighter	Cigarette lighter	Match Cigarette lighter	Cigarette lighter Match

Fire Cause

Fire Cause	#	%	Civ Inj	Civ Fatal	FS Fatal	\$Loss
All Other Causes	80	52.6%	2	2	0	\$1,899,540
Intentional	56	36.8%	0	0	0	\$378,320
Playing with Heat Source	5	3.3%	0	0	0	\$1,900
Smoking	4	2.6%	0	1	0	\$83,100
Electrical Distribution	2	1.3%	0	0	0	\$25,050
Appliances	2	1.3%	0	0	0	\$9,500
Fireworks	1	0.7%	0	0	0	\$710
Heating	1	0.7%	0	0	0	\$30
Cooking	1	0.7%	0	0	0	\$2,000
Grand Total	152	100.0%	2	3	0	\$2,400,150



Fire in Idaho 2002

Wildland Fires

Wildland fires are any fires involving vegetative fuels that occur in the wildland or urban-wildland interface areas, including those fires that threaten or consume structures. Grass and crops are included as wildland vegetation. Thirty-eight departments submitted data using the wildland module.

These following figures include only incidents submitted to us by city and rural fire departments around the state They do not include any wildland fires on Idaho Department of Lands, Forest Service, and BLM



		Resp							Total
Fire Cause	%	Time	Dur	Staffing	Арр	\$Loss	# Buildings	# Threatened	Acres
Other	7.6%	0:07	0:47	6.0	2.8	\$18,800	0	2	121.4
Natural source	6.4%	0:11	1:56	8.1	3.8	\$7,310	0	3	108.3
Equipment	7.0%	0:07	1:13	6.6	3.4	\$101	0	9	196.3
Smoking	3.6%	0:04	0:52	4.3	1.8	\$100	0	0	41.1
Open fire	10.6%	0:10	1:30	4.2	2.2	\$90	0	3	172.9
Debris/veg burning	17.6%	0:06	0:57	6.7	2.8	\$9,600	1	10	743.9
Incendiary	8.2%	0:06	1:03	4.4	3.2	\$0	0	2	1,012.2
Misuse of fire	7.3%	0:05	0:58	5.7	2.9	\$2,500	0	1	31.8
Undetermined	31.8%	0:06	0:53	4.9	2.6	\$0	1	5	269.9
Total/Average	100.0%	0:07	1:04	5.5	2.8	\$38,501	2	35	2,697.8

Top 10 Heat Source	%	Resp Time	Dur	Staffing	Арр	\$Loss	# Buildings	# Threatened	Total Acres
Unknown	32.4%	0:06	0:59	4.9	2.7	\$0	0	5	1,290.50
Match	12.4%	0:06	0:36	5.4	2.4	\$0	0	1	631.8
Flame used for lighting	7.9%	0:05	0:47	4.9	2.4	\$0	0	3	105
Other	7.0%	0:08	0:57	5.5	2.3	\$1,090	0	2	85.2
Fireworks	7.0%	0:05	1:03	5.5	3.6	\$2,500	0	0	29.5
Hot ember/ash	6.1%	0:07	1:11	6.5	2.9	\$0	0	3	218.5
Hot/smoldering object	3.6%	0:06	0:53	6.0	2.7	\$100	1	0	13.5
Lightning	3.3%	0:14	1:15	7.5	3.3	\$250	0	3	69.1
Spark, ember	3.3%	0:09	1:07	5.3	3.1	\$18,101	0	6	90.9
Heat from open flame	3.3%	0:06	1:02	6.7	3.1	\$8,000	1	8	11.5

Area Type	%	Resp Time	Dur	Staffing	Арр	\$Loss	# Buildings	# Threatened	Total Acres
Rural	25.8%	0:09	1:23	7.1	3.2	\$17,450	1	15	1,182.10
Urban	27.3%	0:04	0:27	4.4	2.4	\$2,750	1	4	31.3
Rural/urban	34.2%	0:05	0:40	4.7	2.3	\$200	0	5	68.4
Urban interface	12.7%	0:11	2:45	7.2	4.0	\$18,101	0	11	1,416

Structures

Property Type



68.9% Residential Fires (single family dwellings, apartments, mobile



1.7% Institutional/Educational Fires

(nursing homes, daycare centers, hospitals, prisons, mental institutions, schools, colleges, universities, academies)



2.1% Public Assembly Fires (churches, amusement centers, stadiums, libraries, restaurants, theaters)



3.7% Industrial, Manufacturing Fires

(basic industry, manufacturing, agriculture)

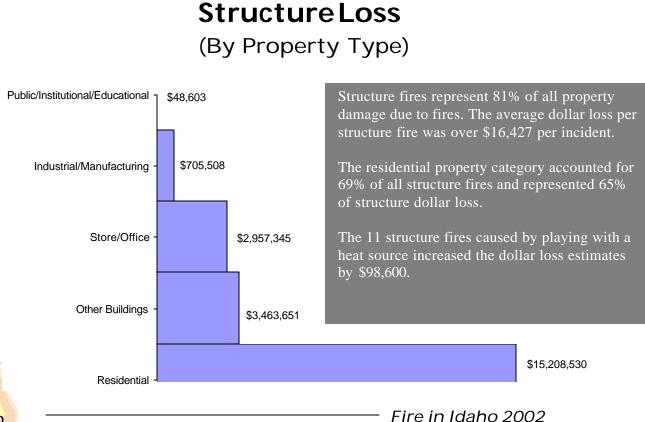


19% Other Building Fires

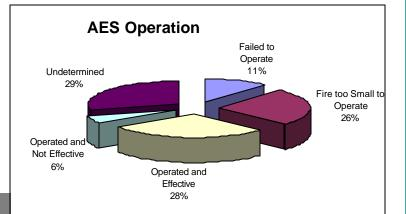
(storage, residential garages, vacant buildings, unknown, outdoor)



4.5% Store/Office Fires (food markets, department stores, specialty shops, service stations, offices)



Automatic Extinguishing System (AES)



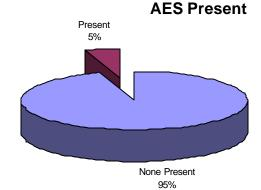
Only 4.4% of buildings involved in fires were equipped with AES. Types of buildings involved included:

- Residential (hotels, board and care residences, multifamily) 23.8%
- Institutions and educational buildings - 21.4%
- Stores/offices 19%
- Public buildings 16.7%
- Industrial/manufacturing 14.3%
- All others 4.8%.

Most systems were wet pipes.

The AES failed in only four fire situations. Three fires were not in the area protected by the system. In one situation the system did not operate properly





Structure

Smoke and Heat Detector Use

Your chances of dying in a residential fire without a working detector is 7.6 times greater than dying in a residence with a working detector. During 2002 fewer homes with detectors were involved in fires than 2001. Detectors were present in over a fourth of the fires. Almost half of all homes involved in fires did not have a detector. In those homes with detectors, over half operated, alerting the occupants 58% of the time.



The main reason for failure was a missing or dead battery. **Maintenance is the key factor to ensure a working detector as most homes now have a smoke or heat detector installed.**

			Civ	Civ	FS				
Detector Present	#	%	Inj	Fatal	Fatal	\$Loss	#Bldg	#Res	#Acres
Yes	329	28.7%	20	3	0	\$6,435,259	225	1,542	0
No	503	43.8%	19	2	0	\$11,611,130	296	478	2
Unknown	209	18.2%	8	3	0	\$4,877,190	186	256	0
(blank)	107	9.3%	0	0	0	\$572,150	63	174	6
Grand Total	1,148	100.0%	47	8	0	\$23,495,729	770	2,450	8

If present, how did it operate?

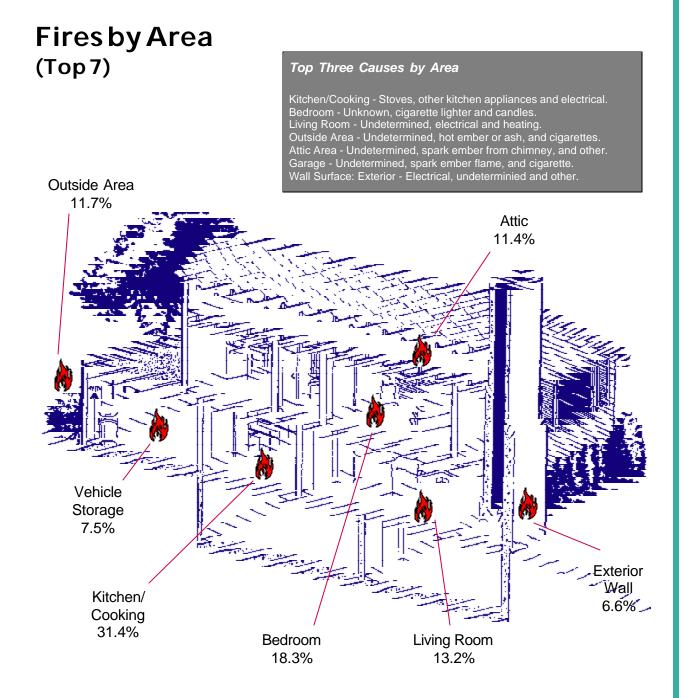
			Civ	Civ	FS				
Detector Operating	#	%	Inj	Fatal	Fatal	\$Loss	#Bldg	#Res	#Acres
Failed to Operate	60	18.2%	6	2	0	\$1,305,850	40	261	0
Fire too small to operate	46	14.0%	0	0	0	\$161,901	21	203	0
Operated	173	52.6%	9	0	0	\$4,050,348	128	951	0
Undetermined	49	14.9%	5	1	0	\$802,160	35	126	0
(blank)	1	0.3%	0	0	0	\$115,000	1	1	0
Grand Total	329	100.0%	20	3	0	\$6,435,259	225	1,542	0

If present and operating, what effect did it have?

			Civ	Civ	FS				
Detector Effective	#	%	Inj	Fatal	Fatal	\$Loss	#Bldg	#Res	#Acres
Alerted Occupants	100	57.8%	9	0	0	\$1,863,725	89	689	0
Failed to alert occupants	4	2.3%	0	0	0	\$20,000	4	9	0
No occupants	20	11.6%	0	0	0	\$659,500	19	37	0
Occupants failed to respond	1	0.6%	0	0	0	\$500	1	100	0
Undetermined	48	27.7%	0	0	0	\$1,506,623	15	116	0
Grand Total	173	100.0%	9	0	0	\$4,050,348	128	951	0

If present and failed to operate, what was the reason?

			Civ	Civ	FS				
Detector Failed	#	%	Inj	Fatal	Fatal	\$Loss	#Bldg	#Res	#Acres
Battery discharged/dead	5	8.3%	0	0	0	\$107,500	5	6	0
Battery missing/discon	14	23.3%	3	2	0	\$188,700	12	18	0
Defective	1	1.7%	0	0	0	\$400	0	1	0
Hardwired power failure	5	8.3%	0	0	0	\$123,650	4	9	0
Lack of cleaning	1	1.7%	0	0	0	\$2,400	1	4	0
Undetermined	34	56.7%	3	0	0	\$883,200	18	223	0
Grand Total	60	100.0%	6	2	0	\$1,305,850	40	261	0



		Civ	Civ					FS
Area Origin	%	Inj	Fatal	\$Loss	#Buildings	#Residential	#Acres	Inj
Cooking area, kitchen total	31.4%	8	0	\$763,286	58	693	0	1
Bedroom - < 5 persons; included are jail or prison total	18.3%	10	0	\$922,740	44	179	0	4
Common room: den, family room, living room, lounge total	13.2%	2	2	\$780,300	28	98	0	0
Outside area, other total	11.7%	0	0	\$58,400	18	45	5	0
Attic: vacant, crawl space above top story, cupola total	11.4%	1	0	\$475,400	30	39	0	1
Vehicle storage area: garage, carport total	7.5%	4	0	\$615,355	18	50	0	2
Wall surface: exterior total	6.6%	1	0	\$307,950	13	126	0	0

Fire in Idaho 2002

23

Casualties

Firefighter Injuries

The majority of all fires occurred outside of the structure. Building suppression activities were the most hazardous, causing 77.5% of the injuries. No severe injuries were reported during 2002, and there was no time lost. There were 27.5% moderate injuries of which 37.5% were treated by a physician. Career firefighters had 42.5% of the injuries, and all other injuries were volunteers. Career firefighters go on more calls than volunteers. Most injuries to firefighters occur when they are rested and on the first call. There was one occurrence when the firefighter had gone on six previous incidents.

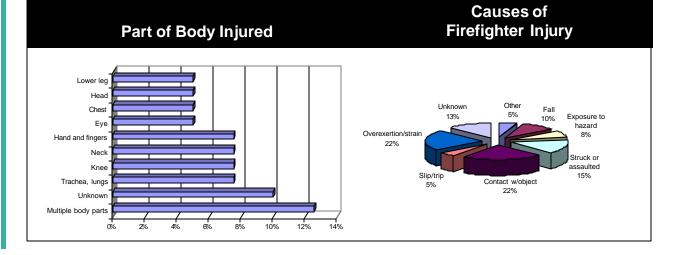
The primary reported symptom is pain. The cause of injury, 22.5% of the time, was contact with an object or overexertion/ strain. Protective equipment was a factor in 27.5% of the incidents. Continued documentation of failed equipment will increase the development of safer equipment. Sixty-three percent of the injuries to firefighters occurred fighting residential fires.

Typical Profile

A 35-year old male career/volunteer, firefighter who is rested, performs suppression activities for a home attic or bedroom fire on a Tuesday in February between 4 and 8 p.m. The heat source is from an open flame or smoking. It is unknown whether a smoke detector is present or what causes the fire. He requires treatment by a physician for pain caused by overexertion, strain or contact with an object during the suppression. He loses no work time.

Profile based on statistics of firefighter injuries.





Fire in Idaho 2002

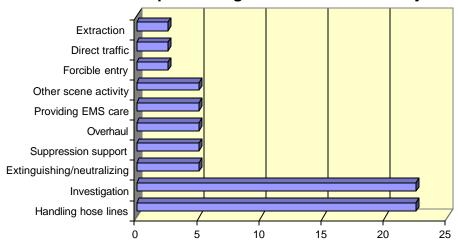
Casualties



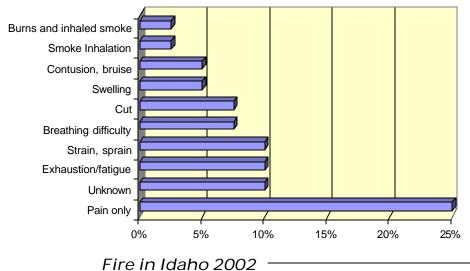
Firefighter Statistics Per Building Fire

Total Man-Hours	21,
Average Man Hours Per Fire	
Average Number of Personnel	
Average Response Time	0

Top 10 Firefighter Activities When Injured









Casualties

Civilian Injuries and Fatalities

There were 57 civilian injuries and 10 civilian deaths due to fire during 2002. However, in this section we will look at the 53 incidents of which we have complete detailed information regarding the casualties. October had the highest number of casualties. Twenty-two percent of all casualties occurred on Tuesday, Thursday and Saturday respectively. The injuries occurred between 12 and 4 a.m. and 4 and 8 p.m. 38% of the time. Eight deaths were in the home (one mobile home). Exposure to fire products (flame, heat, smoke or gas) was the main cause of injury or death in 48% of the time. Ten percent more males than females were injured. The age group most affected was the 30 year-olds (28%). For ignition causes, 57% of the fires were determined as unintentional and 2.4% were intentional. Equipment failed 14% of the time. There were 21% coded as being under investigation.

Where did these incidents occur? Eighty-one percent were in the family home with 10% in the bedroom. Five percent were in a vehicle. Forty-three percent of the activities of the injured was unknown. Equipment failure was a heat source 19% of the time.

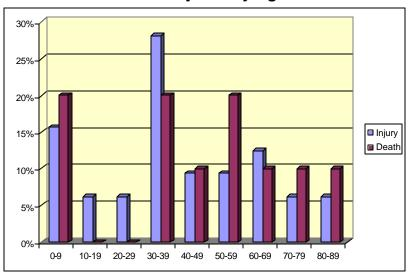
The main heat source by age group is as follows:

Age Group	Heat Source
19 and under	Candles
20-year olds	Candles and equipment
30-year olds	Equipment
40-year olds	Candles
50-year olds	Undetermined
60-year olds	Smoking
70-year olds	Cooking
80-year olds	Cooking
	Ceoking



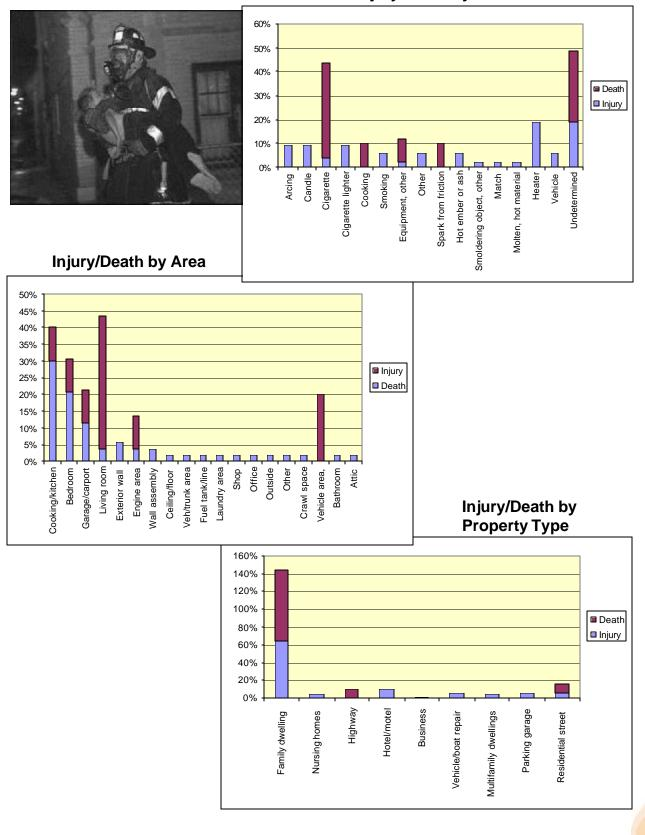
10 Deaths 57 Injuries

Were any fire protection devices working? It was unknown in 71% of the time whether the battery or hard wire smoke detector worked in the burning building. Fire personnel identified that 14% of the devices operated and 14% failed. The working detectors alerted all occupants and there were no deaths. Failed detectors resulted in two deaths. There were two incidents in nursing homes with Automatic Extinguishing Systems. The AES did not activate as the smoke detector alerted the occupants.



Deaths and Injuries by Age

Civilian Injury/Deaths

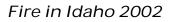


Injury/Death by Heat Source



Submitted by Gem County Fire Protection District #1 Boise Cascade Fire - January 24, 2002

> WE NEED YOUR HELP. Please submit photographs of interesting fires that we can use in our publications.

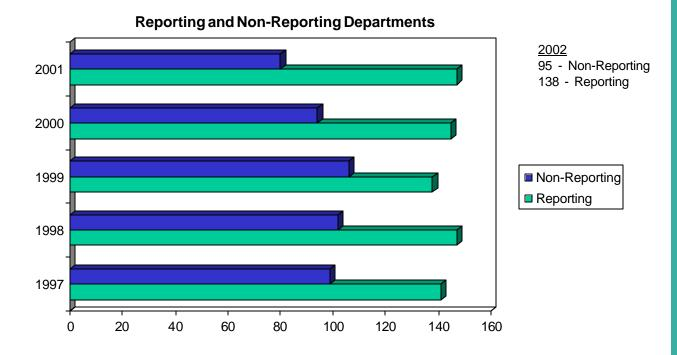




The following is a listing of fire department responses that have submitted to the Idaho Fire Incident Reporting System during 2002.

We wish to extend a very special thanks to those departments which are currently participating in the incident reporting system. Congratulations to these 14 counties with participation at 100%: Ada, Bear Lake, Bonneville, Butte, Canyon, Franklin, Gem, Gooding, Jerome, Kootenai, Madison, Minidoka, Power and Teton.

This annual report is the compilation of the information that we have received from reporting departments. Without the input from each of the individual fire departments, this report would not be possible. We appreciate all of the support which is essential to the production of this report. If you are interested in participating in the Idaho State Incident Reporting System, please call (208) 334-4373.



			Ş	a .	· ()	Cont .	, <i>1</i> 3%	4				000	Civilia	Contract Contract	FUT GENICE	Service Catalities	
FDID	Department Name	THE \	ENG -	Over 1	ualand 1	Centre 1		Callents		AR I	TOPHIC L		A Construction of the second s		۱	اللج: الأو الح: (1	} * ~ ∖
01100	BOISE FD	804	9808	28	391	433	661	1545	0	23	13,693	27.5%	\$ 720,570.00	10	0		0
01236	NORTH ADA COUNTY F&R	156	29	2		45			0		564	1.1%	\$ 56,850.00	3	0		0
01246	KUNA FD	120	379	0	13	40	57	18	0	0	627	1.3%	\$ 28,500.00	0	0	0	0
01313	MERIDIAN FD	185	1183	4	35	94	358	177	0	3	2,039	4.1%	\$ 1,049,750.00	2	1	1	0
01342	STAR FD	87	4	0		16			1	1	165	0.3%	\$ 84,290.00	0	0	0	0
01344	EAGLE FPD	88	56	3		34			0		377	0.8%	\$ 127,000.00	1	0	1	0
01	ADA COUNTY	1440	11459	37	523	662	1279	2035	1	29	17465	35.1%	\$ 2,066,960.00	16	1	5	0
-																	
00000					0	05						0.40/	*				
03320 03334	COUNCIL VFD INDIAN VALLEY RFD	11 No 200 ort	2	0	0	25	3		0	0	42	0.1%	\$-	0	0	0	0
03340	MEADOWS VALLEY RFD	No report No report															
	ADAMS COUNTY	11 NO TEPOIT	2	0	0	25	3	1	0	0	42	0.1%	\$ -	0	0	0	0
				Ť						, i	_	0.1.70	Ŷ		, v	Ű	
05101	POCATELLO CITY FD	148	1720	11	105	66	164	101	0	1	2,316	4.6%	\$ 433,475.00	6	0	3	0
05207	CHUBBUCK CITY/RURAL FD	59	1	0		6			1	0	127	0.3%	\$ 206,000.00	0	0	0	0
05322	ARIMO FD	No report															
05326	DOWNEY FD	No report															
05328	INKOM FD	No report														0	0
05329	LAVA HOT SPRINGS FD	9	1	0	2	0	2	1	0	0	15	0.0%	\$ 20,000.00	0	0	0	0
05331	POCATELLO VALLEY FD	No report															
05340	MCCAMMON FD	1	0	0		0			0	0		0.0%	\$ -	0	0	0	0
05	BANNOCK COUNTY	217	1722	11	131	72	186	119	1	1	2460	4.9%	\$ 659,475.00	6	0	3	0
											_						
07301	MONTPELIER CITY FD	4	0	0	_	0			0		7	0.0%	\$ 12,000.00	0	0	0	0
07334	PARIS FD	5	0	0		1					-	0.0%	\$ 21,500.00	0	0	_	0
07335	DINGLE FD	4	0	0		0						0.0%	\$-	0	0		0
07336	OVID FD	14	0	0	_	2			0			0.0%	\$ 1,800.00	0	0	_	0
07337	GEORGETOWN FD	4	0	0	_	5			0			0.0%	\$-		0	_	0
07338 07339	PEGRAM FD GENEVA FD	2	0	0		1	-		0			0.0%	\$ 1,000.00 \$ -	0	0		0
07341	FISHHAVENFD	1	0	0		1			0			0.0%	\$ -	0	0	0	0
07342	ST. CHARLES FD	5	0	0		0				0	-	0.0%	\$ -	0	0	_	0
07343	BENNINGTON FD	16	0	0		13			0		-	0.0%	\$ 2,000.00	0	0	0	0
07344	NOUNAN FD	0	0	0		0		-	0			0.0%	\$ -	0	0	0	0
	BEAR LAKE COUNTY	58	0	0	_	24			0		-	0.2%	\$ 38,300.00	0	0	0	0
09302	PLUMMER-GATEWAY FD	27	34	0	17	3	17	7	0	0	105	0.2%	\$ 499,000.00	0	0	0	0
09330	FERNWOOD RURAL FPD	No report															
9366	ST MARIES FPD	No report															
09335	TENSED FPD	No report															
	BENEWAH COUNTY	27	34	0		3			0			0.2%	\$ 499,000.00	0			0
11101	BLACKFOOT FD	152	34 0	0 3		3 39			0 1	0 8		0.2% 0.7%	\$ 499,000.00 \$ 273,850.00	0	0		0
11101 11303	BLACKFOOT FD ABERDEEN FD	152 No report							0 1								0 0
11101 11303 11334	BLACKFOOT FD ABERDEEN FD FORT HALL FD	152	0	3	40	39	40	73	1	8	356	0.7%	\$ 273,850.00	0		0	0
11101 11303 11334 11355	BLACKFOOT FD ABERDEEN FD FORT HALL FD SHELLEY RURAL FPD	152 No report No report 1	0	3	40	39	40	73	1	8	356	0.7%	\$ 273,850.00 \$ 13,000.00	0	0	0	0
11101 11303 11334 11355 11357	BLACKFOOT FD ABERDEEN FD FORT HALL FD SHELLEY RURAL FPD FIRTH FD	152 No report No report 1 52	0	3	40	39	40	73	1	8	356	0.7%	\$ 273,850.00	0		0	0 0 0 0
11101 11303 11334 11355 11357 11360	BLACKFOOT FD ABERDEEN FD FORT HALL FD SHELLEY RURAL FPD FIRTH FD ATOMIC CITY FD	152 No report No report 1 52 No report	0	3 0 0	40 0 3	39 0 1	40 0 6	73 0 3	1	0 1	356 1 88	0.7%	\$ 273,850.00 \$ 13,000.00 \$ 120,200.00	0	0	0	000000000000000000000000000000000000000
11101 11303 11334 11355 11357 11360	BLACKFOOT FD ABERDEEN FD FORT HALL FD SHELLEY RURAL FPD FIRTH FD	152 No report No report 1 52	0	3	40 0 3	39	40 0 6	73 0 3	1	8	356 1 88	0.7%	\$ 273,850.00 \$ 13,000.00	0	0	0	0 0 0 0 0
11101 11303 11334 11355 11357 11360	BLACKFOOT FD ABERDEEN FD FORT HALL FD SHELLEY RURAL FPD FIRTH FD ATOMIC CITY FD	152 No report No report 1 52 No report	0	3 0 0	40 0 3	39 0 1	40 0 6	73 0 3	1	0 1	356 1 88	0.7%	\$ 273,850.00 \$ 13,000.00 \$ 120,200.00	0	0	0	0 0 0 0 0
11101 11303 11334 11355 11357 11360 11	BLACKFOOT FD ABERDEEN FD FORT HALL FD SHELLEY RURAL FPD FIRTH FD ATOMIC CITY FD BINGHAM COUNTY	152 No report No report 1 52 No report	0	3 0 0	40 0 3	39 0 1	40 0 6	73 0 3	1	0 1	356 1 88	0.7%	\$ 273,850.00 \$ 13,000.00 \$ 120,200.00 \$ 407,050.00	0	0	0	0 0 0 0 0
11101 11303 11334 11355 11357 11360 11	BLACKFOOT FD ABERDEEN FD FORT HALL FD SHELLEY RURAL FPD FIRTH FD ATOMIC CITY FD	152 No report No report 1 52 No report	0 0 22 22	3 0 0	40 0 33 43 62	39 0 1	40 0 6 46 57	73 0 3 76 177	1	0 1 9 1	356 1 88 445 891	0.7% 0.0% 0.2% 0.9%	\$ 273,850.00 \$ 13,000.00 \$ 120,200.00	0	0	0 0 0 0	0 0 0 0 0
11101 11303 11334 11355 11357 11360 11 13203	BLACKFOOT FD ABERDEEN FD FORT HALL FD SHELLEY RURAL FPD FIRTH FD ATOMIC CITY FD BINGHAM COUNTY KETCHUM FD	152 No report No report 1 52 No report 205 	0 0 22 22 505	3 0 0 3 3	40 0 33 43 62	39 0 1 40 47	40 0 6 46 57	73 0 3 76 177	1 0 0 1	8 0 1 9 9	356 1 88 445 891	0.7% 0.0% 0.2% 0.9%	\$ 273,850.00 \$ 13,000.00 \$ 120,200.00 \$ 407,050.00 \$ 190,200.00	0 0 0 0	0 1 0 1	0 0 0 0	0 0 0 0 0 0 0
11101 11303 11334 11355 11357 11360 11 13203 13301	BLACKFOOT FD ABERDEEN FD FORT HALL FD SHELLEY RURAL FPD FIRTH FD ATOMIC CITY FD BINGHAM COUNTY KETCHUM FD HAILEY CITY FD	152 No report 1 52 No report 205 39 30	0 0 22 22 505	3 0 0 3 3	40 0 33 43 62 53	39 0 1 40 47	40 0 6 46 57 23	73 0 3 76 177 38	1 0 0 1	8 0 1 9 1 1 0	356 1 88 445 891 414	0.7% 0.0% 0.2% 0.9% 1.8% 0.8%	\$ 273,850.00 \$ 13,000.00 \$ 120,200.00 \$ 407,050.00 \$ 190,200.00	0 0 0 0	0 1 0 1	0 0 0 0 0	0 0 0 0 0 0 0 0
11101 11303 11334 11355 11357 11360 11300 13203 13301 13302 13306	BLACKFOOT FD ABERDEEN FD FORT HALL FD SHELLEY RURAL FPD FIRTH FD ATOMIC CITY FD BINGHAM COUNTY KETCHUM FD HAILEY CITY FD BELLEVUE CITY FD	152 No report 1 52 No report 205 39 30	0 0 22 22 22 505 248	3 0 0 3 3 3 1	40 0 33 43 62 53 9	39 0 1 40 47 21	40 0 6 46 57 23 8	73 0 3 76 177 38 35	1 0 0 1 1 0 0	8 0 1 9 1 1 0 0	356 1 88 445 891 414 80	0.7% 0.0% 0.2% 0.9% 1.8% 0.8%	\$ 273,850.00 \$ 13,000.00 \$ 120,200.00 \$ 407,050.00 \$ 190,200.00 \$ 38,425.00 \$ 45,000.00	0 0 0 0	0 1 0 1 0 0 0	0 0 0 0 0 0 0	0 0 0 0 0 0 0 0 0 0 0 0 0 0 0 0
11101 11303 11334 11355 11357 11360 11 13203 13301 13302 13306 13334 13354	BLACKFOOT FD ABERDEEN FD FORT HALL FD SHELLEY RURAL FPD FIRTH FD ATOMIC CITY FD BINGHAM COUNTY KETCHUM FD HAILEY CITY FD BELLEVUE CITY FD SUN VALLEY FD WOOD RIVER FPD CAREY RURAL FPD	152 No report 1 52 No report 205 39 30 No report 6	0 22 22 505 248 14	3 0 0 3 3 3 1	40 0 33 43 62 53 9	0 1 40 47 21 8	40 0 6 46 57 23 8	73 0 3 76 177 38 35	1 0 0 1 0 0 0	8 0 1 9 1 1 0 0	356 1 88 445 891 414 80	0.7% 0.0% 0.2% 0.9% 1.8% 0.8%	\$ 273,850.00 \$ 13,000.00 \$ 120,200.00 \$ 407,050.00 \$ 190,200.00 \$ 38,425.00 \$ 45,000.00	0 0 0 0 0 0 0	0 11 0 1 0 0 0 0	0 0 0 0 0 0 0	0 0 0 0 0 0 0 0 0 0 0 0 0
11101 11303 11334 11355 11357 11360 11 13203 13301 13302 13306 13334 13354	BLACKFOOT FD ABERDEEN FD FORT HALL FD SHELLEY RURAL FPD FIRTH FD ATOMIC CITY FD BINGHAM COUNTY KETCHUM FD HAILEY CITY FD BELLEVUE CITY FD BELLEVUE CITY FD SUN VALLEY FD WOOD RIVER FPD	152 No report 1 52 No report 205 39 30 No report 6 36	0 0 22 22 22 505 248	3 0 0 3 3 3 1	40 0 33 43 62 53 9 9 11	0 1 40 47 21 8	40 0 6 46 57 23 8 8 6	73 0 3 76 177 38 35 13	1 0 0 1 0 0 0	8 0 1 9 0 1 0 0 0	356 1 88 445 891 414 80	0.7% 0.0% 0.2% 0.9% 1.8% 0.8%	\$ 273,850.00 \$ 13,000.00 \$ 120,200.00 \$ 407,050.00 \$ 407,050.00 \$ 38,425.00 \$ 339,425.00 \$ 339,310.00	0 0 0 0 0 0 0	0 11 0 1 0 0 0 0	0 0 0 0 0 0 0 0 1	0 0 0 0 0 0 0 0 0 0 0 0 0 0 0 0
11101 11303 11334 11355 11357 11360 11 13203 13301 13302 13306 13334 13354	BLACKFOOT FD ABERDEEN FD FORT HALL FD SHELLEY RURAL FPD FIRTH FD ATOMIC CITY FD BINGHAM COUNTY KETCHUM FD HAILEY CITY FD BELLEVUE CITY FD SUN VALLEY FD WOOD RIVER FPD CAREY RURAL FPD	152 No report 1 52 No report 39 30 No report 6 36 No report	0 22 22 505 248 14	3 0 0 3 3 3 1 1	40 0 33 43 62 53 9 9 11	39 0 1 40 47 21 8 8 8	40 0 6 46 57 23 8 8 6	73 0 3 76 177 38 35 13	1 0 0 1 0 0 0 0	8 0 1 9 0 1 0 0 0	356 1 88 445 891 414 80 76	0.7% 0.0% 0.2% 0.9% 1.8% 0.8% 0.2%	\$ 273,850.00 \$ 13,000.00 \$ 120,200.00 \$ 407,050.00 \$ 407,050.00 \$ 38,425.00 \$ 339,425.00 \$ 339,310.00	0 0 0 0 0 0 0 0	0 1 0 0 0 0 0 0 0	0 0 0 0 0 0 0 0 1	
11101 11303 11334 11355 11357 11360 11360 11300 13203 13301 13302 13306 13334 13354 13	BLACKFOOT FD ABERDEEN FD FORT HALL FD SHELLEY RURAL FPD FIRTH FD ATOMIC CITY FD BINGHAM COUNTY KETCHUM FD HAILEY CITY FD BELLEVUE CITY FD SUN VALLEY FD WOOD RIVER FPD CAREY RURAL FPD BLAINE COUNTY	152 No report 1 52 No report 205 39 30 No report 6 36 No report 111	0 22 22 505 248 14	3 0 0 3 3 3 1 1	40 0 33 43 62 53 9 9 11	39 0 1 40 47 21 8 8 8	40 0 6 46 57 23 8 8 6	73 0 3 76 177 38 35 13	1 0 0 1 0 0 0 0	8 0 1 9 0 1 0 0 0	356 1 88 445 891 414 80 76	0.7% 0.0% 0.2% 0.9% 1.8% 0.8% 0.2%	\$ 273,850.00 \$ 13,000.00 \$ 120,200.00 \$ 407,050.00 \$ 407,050.00 \$ 38,425.00 \$ 339,425.00 \$ 339,310.00	0 0 0 0 0 0 0 0	0 1 0 0 0 0 0 0 0	0 0 0 0 0 0 0 0 1	0 0 0 0 0 0 0 0 0 0 0 0 0 0 0 0 0 0 0
11101 11303 11334 11355 11357 11360 11300 13301 13302 13306 13334 13354 13354 13	BLACKFOOT FD ABERDEEN FD FORT HALL FD SHELLEY RURAL FPD FIRTH FD ATOMIC CITY FD BINGHAM COUNTY KETCHUM FD HAILEY CITY FD BELLEVUE CITY FD SUN VALLEY FD WOOD RIVER FPD CAREY RURAL FPD BLAINE COUNTY PLACERVILLE FD	152 No report 1 52 No report 205 30 No report 6 36 No report 111	0 22 22 505 248 14	3 0 0 3 3 3 1 1	40 0 33 43 62 53 9 9 11	39 0 1 40 47 21 8 8 8	40 0 6 46 57 23 8 8 6	73 0 3 76 177 38 35 13	1 0 0 1 0 0 0 0	8 0 1 9 0 1 0 0 0	356 1 88 445 891 414 80 76	0.7% 0.0% 0.2% 0.9% 1.8% 0.8% 0.2%	\$ 273,850.00 \$ 13,000.00 \$ 120,200.00 \$ 407,050.00 \$ 407,050.00 \$ 38,425.00 \$ 339,425.00 \$ 339,310.00	0 0 0 0 0 0 0 0	0 1 0 0 0 0 0 0 0	0 0 0 0 0 0 0 0 1	0 0 0 0 0 0 0 0 0 0 0 0 0 0 0 0 0 0 0
11101 11303 11334 11357 11357 11360 11300 13203 13301 13302 13304 13334 13354 13354 13354 13354 13354	BLACKFOOT FD ABERDEEN FD FORT HALL FD SHELLEY RURAL FPD FIRTH FD ATOMIC CITY FD BINGHAM COUNTY KETCHUM FD HAILEY CITY FD BELLEVUE CITY FD SUN VALLEY FD WOOD RIVER FPD CAREY RURAL FPD BLAINE COUNTY PLACERVILLE FD CENTERVILLE FD	152 No report 1 52 No report 205 39 30 No report 6 36 No report 111	0 22 22 505 248 14 1 768	3 0 0 3 3 1 0 0 1 5	40 0 33 43 62 53 9 111 135	39 0 1 40 40 47 21 8 8 8 8 8 8 4	40 0 6 46 57 23 8 8 6 94	73 0 3 76 177 38 35 13 263	1 0 0 1 0 0 0 0 0 0 0	8 0 1 9 0 0 0 0 0 1	3366 1 88 445 891 445 891 445 1461 1461	0.7% 0.0% 0.2% 0.9% 1.8% 0.8% 0.2% 0.2% 2.9%	\$ 273,850.00 \$ 13,000.00 \$ 120,200.00 \$ 407,050.00 \$ 407,050.00 \$ 38,425.00 \$ 38,425.00 \$ 339,310.00 \$ 339,310.00 \$ 612,935.00		0 1 0 0 0 0 0 0 0 0	0 0 0 0 0 0 0 1 1 1	0 0 0 0 0 0 0 0 0 0 0 0 0 0 0
11101 11303 11334 11355 11357 11360 11307 13301 13302 13306 13334 13354 13354 13354 13501 15301 15309 15311	BLACKFOOT FD ABERDEEN FD FORT HALL FD SHELLEY RURAL FPD FIRTH FD ATOMIC CITY FD BINGHAM COUNTY KETCHUM FD HAILEY CITY FD BELLEVUE CITY FD SUN VALLEY FD WOOD RIVER FPD CAREY RURAL FPD BLAINE COUNTY PLACERVILLE FD GARDEN VALLEY FD	152 No report 52 No report 205 39 30 No report 6 36 No report 111 No report No report 7 7	0 22 22 505 248 14	3 0 0 3 3 3 1 1	40 0 33 43 62 53 9 111 135	39 0 1 40 47 21 8 8 8	40 0 6 46 57 23 8 8 6 94	73 0 3 76 177 38 35 13 263	1 0 0 1 0 0 0 0 0 0 0	8 0 1 9 0 0 0 0 0 1	3366 1 88 445 891 445 891 445 1461 1461	0.7% 0.0% 0.2% 0.9% 1.8% 0.8% 0.2%	\$ 273,850.00 \$ 13,000.00 \$ 120,200.00 \$ 407,050.00 \$ 407,050.00 \$ 38,425.00 \$ 339,425.00 \$ 339,310.00	0 0 0 0 0 0 0 0	0 1 0 0 0 0 0 0 0	0 0 0 0 0 0 0 1 1 1	0 0 0 0 0 0 0 0 0 0 0 0 0 0 0 0 0 0 0
11101 11303 11334 11355 11357 11360 11307 13301 13302 13301 13302 13304 13354 13354 15301 15301 15313	BLACKFOOT FD ABERDEEN FD FORT HALL FD SHELLEY RURAL FPD FIRTH FD ATOMIC CITY FD BINGHAM COUNTY KETCHUM FD HAILEY CITY FD BELLEVUE CITY FD SUN VALLEY FD CAREY RURAL FPD BLAINE COUNTY PLACERVILLE FD GARDEN VALLEY FD GARDEN VALLEY FD ROBIE CREEK FD	152 No report 1 52 No report 205 30 No report 6 36 No report 111	0 0 22 505 248 14 1 1 768	3 0 0 3 3 1 1 0 0 1 5 0 0	40 0 33 43 62 53 9 9 111 135 0 0	39 0 1 40 47 21 21 8 8 8 8 8 8 4 2 2	40 0 6 46 57 23 8 8 6 6 94	73 0 3 76 177 38 35 13 263 263	1 0 0 0 0 0 0 0 0 0 0 0 0 0 0 0	8 0 1 9 9 0 0 0 1 1	3366 1 88 445 891 414 80 76 1461 9 9	0.7% 0.0% 0.2% 0.9% 0.8% 0.2% 0.2% 2.9% 0.0%	\$ 273,850.00 \$ 13,000.00 \$ 120,200.00 \$ 407,050.00 \$ 407,050.00 \$ 38,425.00 \$ 38,425.00 \$ 339,310.00 \$ 612,935.00 \$ 5,500.00		0 1 1 0 0 0 0 0 0 0 0 0 0 0 0 0 0 0 0 0	0 0 0 0 0 0 0 1 1 1 1 0 0 0	
11101 11303 11334 11355 11357 11360 11300 13301 13302 13306 13334 13354 13354 13354 13354 15315	BLACKFOOT FD ABERDEEN FD FORT HALL FD SHELLEY RURAL FPD FIRTH FD ATOMIC CITY FD BINGHAM COUNTY KETCHUM FD HAILEY CITY FD BELLEVUE CITY FD BELLEVUE CITY FD BUN VALLEY FD WOOD RIVER FPD CAREY RURAL FPD BLAINE COUNTY PLACERVILLE FD GARDEN VALLEY FD ROBIE CREEK FD HORSESHOE BEND FD	152 No report 1 52 No report 205 30 No report 6 36 No report 111 No report No report No report No report No report No report 1	0 22 22 505 248 14 1 768	3 0 0 3 3 1 0 0 1 5	40 0 33 43 62 53 9 9 111 135 0 0	39 0 1 40 40 47 21 8 8 8 8 8 8 4	40 0 6 46 57 23 8 8 6 6 94	73 0 3 76 177 38 35 13 263 263	1 0 0 0 0 0 0 0 0 0 0 0 0 0 0 0	8 0 1 9 9 0 0 0 1 1	3366 1 88 445 891 414 80 76 1461 9 9	0.7% 0.0% 0.2% 0.9% 1.8% 0.8% 0.2% 0.2% 2.9%	\$ 273,850.00 \$ 13,000.00 \$ 120,200.00 \$ 407,050.00 \$ 407,050.00 \$ 38,425.00 \$ 38,425.00 \$ 339,310.00 \$ 612,935.00 \$ 5,500.00		0 1 0 0 0 0 0 0 0 0	0 0 0 0 0 0 0 1 1 1	0 0 0 0 0 0 0 0 0 0 0 0 0 0 0 0 0 0 0
11101 11303 11334 11355 11357 11360 11307 11300 13301 13302 13304 13304 13304 13304 13305 13304 13305 13304 13305 15301 15313 15315 15320	BLACKFOOT FD ABERDEEN FD FORT HALL FD SHELLEY RURAL FPD FIRTH FD ATOMIC CITY FD BINGHAM COUNTY KETCHUM FD HAILEY CITY FD BELLEYUE CITY FD SUN VALLEY FD WOOD RIVER FPD CAREY RURAL FPD BLAINE COUNTY PLACERVILLE FD CAREY RURAL FD GARDEN VALLEY FD ROBIE CREEK FD HORSESHOE BEND FD GRANDJEAN VFD	152 No report 52 No report 205 39 30 No report 6 36 No report 111 No report No report 7 7	0 0 22 22 505 248 14 1 1 768 0 0	3 0 0 0 3 3 3 1 1 0 0 0 5 5 0 0 0 0	40 0 3 3 43 62 53 9 9 9 11 1 135	39 0 1 40 47 21 8 8 8 8 8 8 47 21 2 2 0 0	40 0 6 57 23 8 6 6 94 94	73 0 3 76 177 38 35 13 263 0 0	1 0 0 0 0 0 0 0 0 0 0 0 0 0 0 0 0 0 0	88 00 11 1 00 00 00 00 00	386 1 445 445 891 414 800 76 1461 9 9 6	0.7% 0.0% 0.2% 0.9% 0.8% 0.2% 0.2% 0.2% 0.2% 0.0%	\$ 273,850.00 \$ 13,000.00 \$ 120,200.00 \$ 407,050.00 \$ 190,200.00 \$ 38,425.00 \$ 339,310.00 \$ 45,000.00 \$ 339,310.00 \$ 5,500.00 \$ 5,500.00 \$ -		0 1 1 0 0 0 0 0 0 0 0 0 0 0 0 0 0 0 0	0 0 0 0 0 0 0 0 1 1 1 1 0 0 0 0	
11101 11303 11334 11355 11357 11360 11307 13301 13302 13306 13304 13304 13354 13354 15301 15301 15313 15315 15324	BLACKFOOT FD ABERDEEN FD FORT HALL FD SHELLEY RURAL FPD FIRTH FD ATOMIC CITY FD BINGHAM COUNTY KETCHUM FD HAILEY CITY FD BELLEVUE CITY FD SUN VALLEY FD CAREY RURAL FPD BLAINE COUNTY PLACERVILLE FD CAREY RURAL FPD BLAINE COUNTY PLACERVILLE FD GARDEN VALLEY FD ROBIE CREEK FD HORSESHOE BEND FD GRANDJEAN VFD IDAHO CITY VFD	152 No report 1 52 No report 205 39 30 No report 6 36 No report 111 No report No report 7 No report 5 No report 9 9 9	0 0 22 505 248 14 1 1 768	3 0 0 3 3 1 1 0 0 1 5 0 0	40 0 3 3 43 62 53 9 9 9 11 1 135	39 0 1 40 47 21 21 8 8 8 8 8 8 4 2 2	40 0 6 57 23 8 6 6 94 94	73 0 3 76 177 38 35 13 263 0 0	1 0 0 0 0 0 0 0 0 0 0 0 0 0 0 0	88 00 11 1 00 00 00 00 00	386 1 445 445 891 414 800 76 1461 9 9 6	0.7% 0.0% 0.2% 0.9% 0.8% 0.2% 0.2% 2.9% 0.0%	\$ 273,850.00 \$ 13,000.00 \$ 120,200.00 \$ 407,050.00 \$ 190,200.00 \$ 38,425.00 \$ 339,310.00 \$ 45,000.00 \$ 339,310.00 \$ 5,500.00 \$ 5,500.00 \$ -		0 1 1 0 0 0 0 0 0 0 0 0 0 0 0 0 0 0 0 0	0 0 0 0 0 0 0 0 1 1 1 1 0 0 0 0	0 0 0 0 0 0 0 0 0 0 0 0 0 0 0 0 0 0 0
11101 11303 11334 11355 11357 11360 11307 13301 13302 13304 13304 13334 13354 13354 15301 15309 15311 15315 15320 15321 15320	BLACKFOOT FD ABERDEEN FD FORT HALL FD SHELLEY RURAL FPD FIRTH FD ATOMIC CITY FD BINGHAM COUNTY KETCHUM FD HAILEY CITY FD BELLEVUE CITY FD BELLEVUE CITY FD SUN VALLEY FD WOOD RIVER FPD CAREY RURAL FPD BLAINE COUNTY PLACERVILLE FD GARDEN VALLEY FD ROBIE CREEK FD HORSESHOE BEND FD GRANDJEAN VFD IDAHO CITY VFD CLEAR CREEK FD	152 No report 1 52 No report 30 30 No report 6 36 No report 111 No report No report No report No report No report 9 No report	0 0 22 22 505 248 14 1 1 768 0 0	3 0 0 0 3 3 3 1 1 0 0 0 5 5 0 0 0 0	40 0 3 3 43 62 53 9 9 9 11 1 135	39 0 1 40 47 21 8 8 8 8 8 8 47 21 2 2 0 0	40 0 6 57 23 8 6 6 94 94	73 0 3 76 177 38 35 13 263 0 0	1 0 0 0 0 0 0 0 0 0 0 0 0 0 0 0 0 0 0	88 00 11 1 00 00 00 00 00	386 1 445 445 891 414 800 76 1461 9 9 6	0.7% 0.0% 0.2% 0.9% 0.8% 0.2% 0.2% 0.2% 0.2% 0.0%	\$ 273,850.00 \$ 13,000.00 \$ 120,200.00 \$ 407,050.00 \$ 190,200.00 \$ 38,425.00 \$ 339,310.00 \$ 45,000.00 \$ 339,310.00 \$ 5,500.00 \$ 5,500.00 \$ -		0 1 1 0 0 0 0 0 0 0 0 0 0 0 0 0 0 0 0	0 0 0 0 0 0 0 0 1 1 1 1 0 0 0 0	0 0 0 0 0 0 0 0 0 0 0 0 0 0 0 0 0 0 0
11101 11303 11334 11355 11357 11360 11367 11360 13301 13302 13304 13304 13304 13304 13354 13354 15301 15309 15311 15313 15320 15324 15330 15335	BLACKFOOT FD ABERDEEN FD FORT HALL FD SHELLEY RURAL FPD FIRTH FD ATOMIC CITY FD BINGHAM COUNTY KETCHUM FD HAILEY CITY FD BELLEVUE CITY FD BELLEVUE CITY FD WOOD RIVER FPD CAREY RURAL FPD BLAINE COUNTY PLACERVILLE FD CENTERVILLE FD CAREY FD ROBIE CREEK FD HORSESHOE BEND FD GRANDJEAN VFD IDAHO CITY VFD CLEAR CREEK FD VALLEY OF THE PINES FD	152 No report 1 52 No report 39 30 No report 36 36 No report 111 No report No report	0 0 222 222 505 248 14 1 1 768 0 0 0 0	3 0 0 0 0 0 1 3 3 1 0 0 1 1 5 5 0 0 0 0 0 0	40 0 33 43 62 53 9 9 111 135 0 0 0 0 0	39 0 1 40 47 21 8 8 8 8 8 8 8 8 4 7 21 2 2 0 0	40 0 6 57 23 8 8 6 6 9 4 9 4	73 0 3 3 76 7 6 7 6 7 6 7 6 7 6 7 6 7 6 7 6	1 0 0 0 0 0 0 0 0 0 0 0 0 0 0 0	88 00111 99 00000 0000000000000000000000	386 1 88 445 891 414 80 76 1461 9 9 6 6 6	0.7% 0.0% 0.9% 0.9% 0.8% 0.2% 0.2% 0.2% 0.2% 0.0% 0.0% 0.0%	\$ 273,850.00 \$ 13,000.00 \$ 120,200.00 \$ 407,050.00 \$ 190,200.00 \$ 38,425.00 \$ 339,310.00 \$ 45,000.00 \$ 339,310.00 \$ 5,500.00 \$ 5,500.00 \$ - \$ 275,000.00		0 1 1 0 0 0 0 0 0 0 0 0 0 0 0 0	0 0 0 0 0 0 0 0 1 1 1 1 0 0 0 0 0 0 0	
11101 11303 11334 11355 11357 11360 11307 13301 13302 13304 13304 13334 13354 13354 13354 15309 15311 15313 15315 15324 15330 15324 15335 15330	BLACKFOOT FD ABERDEEN FD FORT HALL FD SHELLEY RURAL FPD FIRTH FD ATOMIC CITY FD BINGHAM COUNTY HAILEY CITY FD BELLEVUE CITY FD BELLEVUE CITY FD SUN VALLEY FD WOOD RIVER FPD CAREY RURAL FPD BLAINE COUNTY PLACERVILLE FD GARDEN VALLEY FD GARDEN VALLEY FD HORSESHOE BEND FD GRANDJEAN VFD IDAHO CITY VFD CLEAR CREEK FD VALLEY OF THE PINES FD WILDERNESS RANCH VFD	152 No report 1 52 No report 30 30 No report 6 36 No report 111 No report No report No report No report No report 9 No report	0 0 222 222 248 768 768 0 0 0 0 0 0 0 0	33 00 33 31 11 5 5 00 00 00 00 00 00 0000000000	40 0 33 43 62 53 9 9 11 135 135 0 0 0 0 0	39 0 1 40 47 21 8 8 8 8 8 8 4 0 0 0 0 0 0 0 0 0 0 0 0	40 0 6 46 	73 0 0 76 76 77 38 355 13 13 263 0 0 0 0 0 0 0 0 0 0 0 0 0 0 0	1 0 0 0 0 0 0 0 0 0 0 0 0 0 0 0 0 0 0 0	88 00 11 99 99 00 00 00 00 00 00 00 00 00 00 00	3366 1 883 445 891 414 800 766 1461 9 9 6 6 12 27	0.7% 0.0% 0.2% 0.9% 0.8% 0.2% 0.2% 0.2% 0.2% 0.0% 0.0% 0.0%	\$ 273,850.00 \$ 13,000.00 \$ 120,200.00 \$ 407,050.00 \$ 190,200.00 \$ 38,425.00 \$ 45,000.00 \$ 339,310.00 \$ 5,500.00 \$ 5,500.00 \$ 5,500.00 \$ 275,000.00 \$ 23,700.00		0 1 1 0 0 0 0 0 0 0 0 0 0 0 0 0 0 0 0 0		0
11101 11303 11334 11355 11357 11360 11300 13301 13302 13304 13304 13304 13304 13304 13304 13304 13304 13304 13304 13305 13304 13305 15301 15313 15320 153324 15335	BLACKFOOT FD ABERDEEN FD FORT HALL FD SHELLEY RURAL FPD FIRTH FD ATOMIC CITY FD BINGHAM COUNTY KETCHUM FD HAILEY CITY FD BELLEVUE CITY FD BELLEVUE CITY FD WOOD RIVER FPD CAREY RURAL FPD BLAINE COUNTY PLACERVILLE FD CENTERVILLE FD CAREY FD ROBIE CREEK FD HORSESHOE BEND FD GRANDJEAN VFD IDAHO CITY VFD CLEAR CREEK FD VALLEY OF THE PINES FD	152 No report 1 52 No report 39 30 No report 36 36 No report 111 No report No report	0 0 222 222 248 14 1 768 0 0 0 0 0 0 0 0 0 0 0 0 0 0 0 0 0 0 0	3 0 0 0 0 0 1 3 3 1 0 0 1 1 5 5 0 0 0 0 0 0	40 0 3 43 	39 0 1 40 47 21 8 8 8 8 8 8 8 8 4 7 21 2 2 0 0	40 0 6 46 577 33 3 8 8 6 6 0 0 0 1 1 1 1 1 1 0 0	733 00 33 76 76 1777 38 355 133 133 263 263 00 00 00 00 00 00 00 0000000000	1 0 0 0 0 0 0 0 0 0 0 0 0 0 0 0 0 0 0 0	88 00 11 00 00 00 00 00 00 00 00 00 00 00	3366 1 88 445 445 445 4445 1414 1414 99 66 12 12 12 77 33	0.7% 0.0% 0.9% 0.9% 0.8% 0.2% 0.2% 0.2% 0.2% 0.0% 0.0% 0.0%	\$ 273,850.00 \$ 13,000.00 \$ 120,200.00 \$ 190,200.00 \$ 38,425.00 \$ 38,425.00 \$ 339,310.00 \$ 612,935.00 \$ 5,500.00 \$ 5,500.00 \$ 275,000.00 \$ 23,700.00 \$ 5,000.00		0 1 1 0 0 0 0 0 0 0 0 0 0 0 0 0	0 0 0 0 0 0 0 1 1 1 0 0 0 0 0 0 0 0 0 0	



-								-									
17201	SANDPOINT FD	46	383	3	40	46	18	59	0	2	597	1.2%	\$ 48,810.00	0	0	0	0
17303	PRIEST RIVER CITY FD	21	0	0	2	5	3	0	1	0	32	0.1%	\$ 115,500.00	0	0	0	0
17314	CLARK FORK VFD	No report															
17316	EAST HOPE FD	No report															
17319	WEST PRIEST LAKE FD	No report															
17333	NORTHSIDE FPD	59	0	0	57	2	50	21	1	3	193	0	\$ 229,600.00	0	0	0	0
17335	WESTSIDE FPD	No report	-	-						-		-		-		-	-
17337	WEST PEND OREILLE FD	21	4	1	11	10	7	4	0	0	58	0.1%	\$ 266,092.00	0	0	0	0
17341	SAGLE FPD	9	29	0	9	0	2	1	0	0	51	1.0%	\$ -	0	0		•
				-					0				Ŧ	1			
17344	COOLIN-CAVANAUGH BAY FPD	6	0	0	1	0	0	0	-	0	7	0.0%	\$ 325,000.00		0		
17349	SCHWEITZER FPD	5	1	0	0	2	0	1	0	0	9	0.0%	\$ 230,000.00	0	0		
	BONNER COUNTY	167	417	4	120	65	80	86	2	5	947	2.4%	\$ 1,215,002.00	1	0		
19101	IDAHO FALLS FD	258	3	17	122	29	76	178	2	4	689	1.4%	\$ 2,410,445.00	2	0	0	
19315	AMMON FD	6	0	0	7	0	1	6	1	0	21	0.0%	\$-	0	0	0	0
19317	UCON FD	1	0	0	0	0	2	1	0	0	4	0.0%	\$-	0	0	0	0
19340	SWAN VALLEY FPD #2	6	6	0	3	0	0	0	0	0	15	0.0%	\$ 494,100.00	0	1	0	0
19	BONNEVILLE COUNTY	271	9	17	132	29	79	185	3	4	729	1.5%	\$ 2,904,545.00	2	1	0	0
21301	BONNERS FERRY CITY FD	23	1	0	3	7	23	1	1		59	0.1%	\$ 345,000.00	0	0	1	0
21315	MOYIE SPRINGS FD	No report															
21313	CURLEY CREEK FPD	26	4	0	2	3	0	1	0	1	34	0.1%	\$ 23,500.00	0	0	0	0
21333	NORTH BENCH FPD	20	1	0	4	0	6	2	0	0	34	0.1%	\$ 23,500.00 \$ 13,750.00	0	0		
			2	0	4	0	0	2	U	J	34	0.1%	φ 13,750.00	J	0	0	. 0
21344	HALL MTN VFD	No report		-	~	-						a		<u> </u>		-	-
21346	NAPLES VFD	19	0	0	20	0	9	2	0	0	50	0.1%	\$ 1,000.00	0	0	0	
21348	PARADISE VALLEY FD	25	4	0	2	0	0	0	0	1	32	0.1%	\$ 243,000.00	0	0		
21	BOUNDARY COUNTY	113	8	0	31	10	38	6	1	2	209	0.4%	\$ 626,250.00	0	0	1	0
L																	
23316	ARCO FD	3	8	0	2	1	3	0	0	0	17	0.0%	\$ 54,000.00	0	0	0	0
23341	LOST RIVER FPD	12	0	0	0	0	1	1	1		15	0.0%	\$ 27,000.00	0	0	0	0
	BUTTE COUNTY	15	8	0	2	1	4	1	1	0	32	0.1%	\$ 81,000.00	0	0		
25334	FAIRFIELD FD	No report															
25340	WEST MAGIC FPD	No report															
		1101epont 0	0	0	0	0	0	0	0	0	0	0.0%	\$ -	0	0	0	0
25	CAMASCOUNT	0	U	U	U	U	U	U	U	U	U	0.0 %	ə -	U	U	0	0
-																	
27101	NAMPA FD	329	2771	3	148	351	905	329	0	3	4,839	9.7%	\$ 1,177,030.00	12	0		
27109	SOUTHWEST RHT	0	1	0	10	0	0	0	0	0	11	0.0%	\$-	0	0		
27211	CALDWELL FD	156	1063	3	35	109	280	166	0	0	1,812	3.6%	\$ 691,130.00	1	0	1	0
27246	CALDWELL RFD	68	138	0	11	21	77	16	0	4	335	0.7%	\$ 236,100.00	0	0	0	0
27307	WILDER RURAL FPD	47	132	0	5	2	13	1	0	0	200	0.4%	\$ 179,700.00	0	0	1	0
27309	NOTUS FD	17	0	0	0	1	2	4	0	0	24	0.0%	\$-	0	0	0	0
27336	MIDDLETON FR & EMS	73	181	0	2	10	25	9	0	0	300	0.6%	\$ 51,900.00	0	0	0	0
27338	PARMA FPD	78	14	0	3	2	17	6	0	0	120	0.2%	\$ -	0	0	0	0
27339	UPPER DEER FLAT FD	20	0	0	0	1	2	7	0	0	30	0.1%	\$ 20,500.00	0	0	0	0
27344	MELBA RURAL FPD	45	- 2	0	2	0	9	2	0	1	61	0.1%	\$ 411,095.00	0	0	0	
27 344		833	4302	6	216	-	3	2					1				
		000	4002	U				540	0	8	7732	15 5%	\$ 2 767 455 00				0
00004		N				497	1330	540	0	8	7732	15.5%	\$ 2,767,455.00	13	0		0
29301	SODA SPRINGS CITY FD CARIBOU COUNTY FD					497	1330	540	0	8	7732	15.5%	\$ 2,767,455.00				0
29305		No report				497	1330	540	0	8	7732	15.5%	\$ 2,767,455.00				0
29306		No report				497	1330	540	0	8	7732	15.5%	\$ 2,767,455.00				0
	BANCROFT CITY FD	No report No report				497	1330	540	0	8	7732	15.5%	\$ 2,767,455.00				0
29309	BANCROFT CITY FD GRACE FD	No report No report No report												13	0	13	
29	BANCROFT CITY FD GRACE FD CARIBOU COUNTY	No report No report No report 0	0	0	0	0	0	0	0	0	0	0.0%	ş -	13	0	13 0	0
29 31201	BANCROFT CITY FD GRACE FD CARIBOU COUNTY BURLEY CITY/N CASSIA RFPD	No report No report No report 0 67	0 3	0										13	0	13 0	0
29 31201 31334	BANCROFT CITY FD GRACE FD CARIBOU COUNTY BURLEY CITY/N CASSIA RFPD DECLO FPD	No report No report No report 0 67 No report	0 3	Ŷ	0	0	0	0	0	0	0	0.0%	ş -	13	0	13 0	0
29 31201	BANCROFT CITY FD GRACE FD CARIBOU COUNTY BURLEY CITY/N CASSIA RFPD DECLO FPD RAFT RIVER FD	No report No report No report 0 67	0	Ŷ	0	0	0	0	0	0	0	0.0% 0.3%	ş -	13	0	13 0	0
29 31201 31334 31338 31340	BANCROFT CITY FD GRACE FD CARIBOU COUNTY BURLEY CITY/N CASSIA RFPD DECLO FPD	No report No report No report 0 67 No report	0 3	Ŷ	0	0	0	0	0	0	0	0.0%	ş -	13	0	13 0	0
29 31201 31334 31338 31340 31340 31342	BANCROFT CITY FD GRACE FD CARIBOU COUNTY BURLEY CITY/N CASSIA RFPD DECLO FPD RAFT RIVER FD OAKLEY FD ALBION FPD	No report No report No report 0 67 No report No report	0 3	Ŷ	0	0	0	0	0 0	0	0 142	0.0% 0.3%	\$\$	13 0 3	0 0 0	13 0	0
29 31201 31334 31338 31340 31340 31342	BANCROFT CITY FD GRACE FD CARIBOU COUNTY BURLEY CITY/N CASSIA RFPD DECLO FPD RAFT RIVER FD OAKLEY FD	No report No report No report 67 No report No report 18	0 3	Ŷ	0	0	0	0	0 0	0	0 142	0.0% 0.3%	\$\$	13 0 3	0 0 0	13 0	0
29 31201 31334 31338 31340 31342 31343	BANCROFT CITY FD GRACE FD CARIBOU COUNTY BURLEY CITY/N CASSIA RFPD DECLO FPD RAFT RIVER FD OAKLEY FD ALBION FPD	No report No report 0 67 No report No report 18 No report	0 3 1	Ŷ	0 18	0	0	0	0 0	0	0 142	0.0% 0.3%	\$ - \$ 150,765.00 \$ 121,800.00	13 0 3	0 0 0	13 0 0	0 0
29 31201 31334 31338 31340 31342 31343	BANCROFT CITY FD GRACE FD CARIBOU COUNTY BURLEY CITY/N CASSIA RFPD DECLO FPD RAFT RIVER FD OAKLEY FD ALBION FPD ACE FPD	No report No report O 67 No report No report 18 No report New	0 3 1	0	0 18	0 11	0 24 2	0 19	0 0	0 0	0 142 24	0.0% 0.3% 0.0%	\$ - \$ 150,765.00 \$ 121,800.00	13 0 3 0	0 0 0	13 0 0	0 0
29 31201 31334 31338 31340 31342 31343	BANCROFT CITY FD GRACE FD CARIBOU COUNTY BURLEY CITY/N CASSIA RFPD DECLO FPD RAFT RIVER FD OAKLEY FD ALBION FPD ACE FPD	No report No report O 67 No report No report 18 No report New	0 3 1 4	0	0 18	0 11	0 24 2	0 19	0 0	0 0	0 142 24	0.0% 0.3% 0.0%	\$ - \$ 150,765.00 \$ 121,800.00	13 0 3 0	0 0 0	13 0 0	0 0
29 31201 31334 31338 31340 31342 31343 31343 31	BANCROFT CITY FD GRACE FD CARIBOU COUNTY BURLEY CITY/N CASSIA RFPD DECLO FPD RAFT RIVER FD OAKLEY FD ALBION FPD ACE FPD CASSIA COUNTY	No report No report 0 67 No report No report No report No report New 85	0 3 1	0	0 18	0 11	0 24 2	0 19	0 0	0 0	0 142 24	0.0% 0.3% 0.0%	\$ - \$ 150,765.00 \$ 121,800.00	13 0 3 0	0 0 0	13 0 0	0 0
29 31201 31334 31338 31340 31342 31343 31343 31 33329	BANCROFT CITY FD GRACE FD CARIBOU COUNTY BURLEY CITY/N CASSIA RFPD DECLO FPD RAFT RIVER FD OAKLEY FD ALBION FPD ACE FPD CASSIA COUNTY DUBOIS CITY FD	No report No report O 67 No report No report 18 No report New	3 1 4	0	0 18 19	0 11 1 12	0 24 2 2 26	0 19 1 20	0 0 0	0 0 0	0 142 24 166	0.0% 0.3% 0.0%	\$ - \$ 150,765.00 \$ 121,800.00 \$ 272,565.00	13 0 3 0 3 3	0 0 0	0 0 0 0 0	0 0 0
29 31201 31334 31338 31340 31342 31343 31343 31 33329	BANCROFT CITY FD GRACE FD CARIBOU COUNTY BURLEY CITY/N CASSIA RFPD DECLO FPD RAFT RIVER FD OAKLEY FD ALBION FPD ACE FPD CASSIA COUNTY	No report No report No report 67 No report No report No report New 85 No report	0 3 1 4	0	0 18	0 11 1 12	0 24 2	0 19	0 0	0 0	0 142 24	0.0% 0.3% 0.0%	\$ - \$ 150,765.00 \$ 121,800.00 \$ 272,565.00	13 0 3 0	0 0 0	0 0 0 0 0	0 0 0
29 31201 31334 31338 31340 31342 31343 31343 31343 31343 31343 31343 31343 31343 31343 31343 31344 31344 31344 31355 31355 315555 315555 315555 315555 315555 315555 315555 315555 315555 315555 315555 315555 315555 315555 3155555 3155555 3155555 3155555 3155555 3155555 3155555 31555555 31555555 3155555555 315555555555	BANCROFT CITY FD GRACE FD CARIBOU COUNTY BURLEY CITY/N CASSIA RFPD DECLO FPD RAFT RIVER FD OAKLEY FD ALBION FPD ACE FPD CASSIA COUNTY DUBOIS CITY FD	No report No report No report 67 No report No report No report New 85 No report	3 1 4	0	0 18 19	0 11 1 12	0 24 2 2 26	0 19 1 20	0 0 0	0 0 0	0 142 24 166	0.0% 0.3% 0.0%	\$ - \$ 150,765.00 \$ 121,800.00 \$ 272,565.00	13 0 3 0 3 3	0 0 0	0 0 0 0 0	0 0 0
29 31201 31334 31338 31340 31342 31343 31 31 33329 33329 33	BANCROFT CITY FD GRACE FD CARIBOU COUNTY BURLEY CITY/N CASSIA RFPD DECLO FPD RAFT RIVER FD OAKLEY FD ALBION FPD ACE FPD CASSIA COUNTY DUBOIS CITY FD CLARK COUNTY	No report No report No report 67 No report No report No report New 85 No report 0	3 1 4	0 0 0	0 18 19	0 11 1 12	0 24 2 2 26	0 19 1 20	0 0 0	0 0 0	0 142 24 166	0.0% 0.3% 0.0%	\$ - \$ 150,765.00 \$ 121,800.00 \$ 272,565.00	13 0 3 0 3 3	0 0 0	0 0 0 0 0	0 0 0
29 31201 31334 31338 31340 31342 31343 31343 31343 31343 33329 33329 33329 33329	BANCROFT CITY FD GRACE FD CCARIBOU COUNTY BURLEY CITY/N CASSIA RFPD DECLO FPD RAFT RIVER FD OAKLEY FD ALBION FPD ACE FPD CASSIA COUNTY DUBOIS CITY FD CLARK COUNTY ELK RIVER FD	No report No report No report No report No report No report No report No report No report	3 1 4	0 0 0	0 18 19	0 11 1 12	0 24 2 2 26	0 19 1 20	0 0 0	0 0 0	0 142 24 166	0.0% 0.3% 0.0%	\$ - \$ 150,765.00 \$ 121,800.00 \$ 272,565.00	13 0 3 0 3 3	0 0 0	0 0 0 0 0	0 0 0
29 31201 31334 31338 31340 31342 31343 31343 31343 31343 31343 33329 33329 33329 33329 33329	BANCROFT CITY FD GRACE FD CARIBOU COUNTY BURLEY CITY/N CASSIA RFPD DECLO FPD RAFT RIVER FD OAKLEY FD ALBION FPD ACE FPD CASSIA COUNTY DUBOIS CITY FD CLARK COUNTY ELK RIVER FD OROFINO CITY FD	No report No report No report 67 No report No report No report New 85 No report 0	3 1 4	0 0 0	0 18 19 0	0 11 1 12 0	0 24 2 2 26 0	0 19 1 20 0	0 0 0 0	0 0 0 0 0 0	0 142 24 166 0	0.0% 0.3% 0.0% 0.0%	\$ - \$ 150,765.00 \$ 121,800.00 \$ 272,565.00 \$ -		0 0 0 0	13 0 0 0 0	0 0 0
29 31201 31334 31338 31340 31342 31343 31343 31343 31343 31343 31343 31343 31343 31343 31343 31343 31343 31343 31344 31345 31344 31345 31344 31345 3135 313	BANCROFT CITY FD GRACE FD CARIBOU COUNTY BURLEY CITY/N CASSIA RFPD DECLO FPD RAFT RIVER FD OAKLEY FD ALBION FPD ACE FPD CASSIA COUNTY DUBOIS CITY FD CLARK COUNTY ELK RIVER FD OROFINO CITY FD TWIN RIDGE FD	No report No report 0 67 No report No report 18 No report No report 0 No report No report No report 2	3 1 4	0 0 0	0 18 19	0 11 1 12	0 24 2 2 26	0 19 1 20	0 0 0	0 0 0	0 142 24 166	0.0% 0.3% 0.0%	\$ - \$ 150,765.00 \$ 121,800.00 \$ 272,565.00	13 0 3 0 3 3	0 0 0	13 0 0 0 0	0 0 0
29 31201 31334 31338 31340 31342 31343 31342 31343 31342 31343 31342 31343 31342 31343 31342 31343 31342 31343 31345 31345 31345 31345 35305 355309	BANCROFT CITY FD GRACE FD CCARIBOU COUNTY BURLEY CITY/N CASSIA RFPD DECLO FPD RAFT RIVER FD OAKLEY FD ALBION FPD ACE FPD CLASSIA COUNTY DUBOIS CITY FD CLARK COUNTY ELK RIVER FD OROFINO CITY FD TWIN RIDGE FD PIERCE VFD	No report No report	3 1 4	0 0 0	0 18 19 0	0 11 1 12 0	0 24 2 2 26 0	0 19 1 20 0	0 0 0 0	0 0 0 0 0 0	0 142 24 166 0	0.0% 0.3% 0.0% 0.0%	\$ - \$ 150,765.00 \$ 121,800.00 \$ 272,565.00 \$ -		0 0 0 0	13 0 0 0 0	0 0 0
29 31201 31334 31342 31342 31342 31343 31342 31343 31342 31343 31343 31343 31343 31343 31343 31345 315305 315305 315305 315312 31545 31545 31545 31545 31545 31545 31545 31545 31545 31545 31545 31545 31545 31545 31555 31555 315555 31555 31555 315555 315555 315555 315555 315555 315555 315555 315555 315555 3155555 3155555 3155555 3155555 3155555 3155555 3155555 3155555 3155555 3155555 3155555 3155555 3155555 3155555 3155555 3155555 3155555 3155555 31555555 31555555 31555555 315555555 3155555555 31555555555 315555555555	BANCROFT CITY FD GRACE FD CARIBOU COUNTY BURLEY CITY/N CASSIA RFPD DECLO FPD RAFT RIVER FD OAKLEY FD ALBION FPD ACE FPD CASSIA COUNTY DUBOIS CITY FD CLARK COUNTY ELK RIVER FD OROFINO CITY FD TWIN RIDGE FD PIERCE VFD WEIPPE RURAL RFD	No report No report No report No report No report 18 No report No report 0 No report 0 No report 0 No report 0 No report No report No report No report No report No report	3 1 4	0 0 0	0 18 19 0 0	0 11 12 0 0	0 24 26 0 0	0 19 1 20 0	0 0 0 0 0	0 0 0 0 0 0 0 0 0	0 142 24 166 0 3	0.0% 0.3% 0.0% 0.3% 0.0%	\$ - \$ 150,765.00 \$ 121,800.00 \$ 272,565.00 \$ - \$ -	13 0 0 3 3 0 0 3 3 0 0 0 0 0 0	0 0 0 0 0	133 00 00 00 00 00	0 0 0 0 0 0
29 31201 31334 31338 31340 31342 31343 31342 31343 31342 31343 31342 31343 31342 31343 31342 31343 31342 31343 31345 31345 31345 31345 35305 355309	BANCROFT CITY FD GRACE FD CCARIBOU COUNTY BURLEY CITY/N CASSIA RFPD DECLO FPD RAFT RIVER FD OAKLEY FD ALBION FPD ACE FPD CLASSIA COUNTY DUBOIS CITY FD CLARK COUNTY ELK RIVER FD OROFINO CITY FD TWIN RIDGE FD PIERCE VFD	No report No report	3 1 4	0 0 0	0 18 19 0	0 11 1 12 0	0 24 2 2 26 0	0 19 1 20 0	0 0 0 0	0 0 0 0 0 0	0 142 24 166 0	0.0% 0.3% 0.0% 0.0%	\$ - \$ 150,765.00 \$ 121,800.00 \$ 272,565.00 \$ -		0 0 0	133 00 00 00 00 00	0 0 0 0 0 0
29 31201 31334 31342 31342 31342 31343 31342 31343 31342 31343 31343 31343 31343 31343 31343 31345 315305 315305 315305 315312 31545 31545 31545 31545 31545 31545 31545 31545 31545 31545 31545 31545 31545 31545 31555 31555 315555 31555 31555 315555 315555 315555 315555 315555 315555 315555 315555 315555 3155555 3155555 3155555 3155555 3155555 3155555 3155555 3155555 3155555 3155555 3155555 3155555 3155555 3155555 3155555 3155555 3155555 3155555 31555555 31555555 31555555 315555555 3155555555 31555555555 315555555555	BANCROFT CITY FD GRACE FD CARIBOU COUNTY BURLEY CITY/N CASSIA RFPD DECLO FPD RAFT RIVER FD OAKLEY FD ALBION FPD ACE FPD CASSIA COUNTY DUBOIS CITY FD CLARK COUNTY ELK RIVER FD OROFINO CITY FD TWIN RIDGE FD PIERCE VFD WEIPPE RURAL RFD	No report No report No report No report No report 18 No report No report 0 No report 0 No report 0 No report 0 No report No report No report No report No report No report	3 1 4	0 0 0	0 18 19 0 0	0 11 12 0 0	0 24 26 0 0	0 19 1 20 0	0 0 0 0 0	0 0 0 0 0 0 0 0 0	0 142 24 166 0 3	0.0% 0.3% 0.0% 0.3% 0.0%	\$ - \$ 150,765.00 \$ 121,800.00 \$ 272,565.00 \$ - \$ -	13 0 0 3 3 0 0 3 3 0 0 0 0 0 0	0 0 0 0 0	133 00 00 00 00 00	0 0 0 0 0 0
29 31201 31334 31338 31340 31342 31343 31342 33329 33329 33329 35301 35303 35305 35305 35309 35312 35338	BANCROFT CITY FD GRACE FD CARIBOU COUNTY BURLEY CITY/N CASSIA RFPD DECLO FPD RAFT RIVER FD OAKLEY FD ALBION FPD ACE FPD CASSIA COUNTY DUBOIS CITY FD CLARK COUNTY ELK RIVER FD OROFINO CITY FD TWIN RIDGE FD PIERCE VFD WEIPPE RURAL RFD SUNNYSIDE FPD	No report No report No report No report 18 No report No report No report No report No report No report No report No report No report	3 1 4	0 0 0	0 18 19 0 0	0 11 12 0 0	0 24 26 0 0	0 19 1 20 0	0 0 0 0 0	0 0 0 0 0 0 0 0 0	0 142 24 166 0 3	0.0% 0.3% 0.0% 0.3% 0.0%	\$ - \$ 150,765.00 \$ 121,800.00 \$ 272,565.00 \$ - \$ -	13 0 0 3 3 0 0 3 3 0 0 0 0 0 0	0 0 0 0 0	13 0 0 0 0 0 0 0 0 0 0 0 0 0 0 0	0 0 0 0 0 0
29 31201 31334 31338 31340 31342 31343 31343 33329 33329 35301 355301 355303 355309 355312 355340 355341	BANCROFT CITY FD GRACE FD CARIBOU COUNTY BURLEY CITY/N CASSIA RFPD DECLO FPD RAFT RIVER FD OAKLEY FD ALBION FPD ACE FPD CASSIA COUNTY DUBOIS CITY FD CLARK COUNTY ELK RIVER FD OROFINO CITY FD TWIN RIDGE FD PIERCE VFD WEIPPE RURAL RFD SUNNYSIDE FPD GREER FD	No report No report No report No report No report 18 No report No report	3 1 4 0 0	0 0 0	0 18 19 0 0 0	0 11 12 0 0 0 0	0 24 2 2 26 0 0 1 1 1 2 2 0 0	0 19 1 20 0 0 0 0	0 0 0 0 0 0 0 0 0 0	0 0 0 0 0 0 0 0 0 0 0 0 0 0 0 0 0 0 0	0 142 24 166 0 0 3 3 144 2	0.0% 0.3% 0.0% 0.3% 0.0%	\$ - \$ 150,765.00 \$ 121,800.00 \$ 272,565.00 \$ - \$ - \$ 255,000.00	13 0 3 0 3 3 0 0 0 0 0 0 0 0 0 0 0 0 0	0 0 0 0 0	133 00 00 00 00 00 00 00 00 00 00	0 0 0 0 0 0 0 0 0 0 0 0 0 0
29 31201 31334 31338 31340 31342 31343 31343 31343 33329 33329 33329 33329 35301 35303 35305 35305 35305 35305 35338 35340 35341 88172	BANCROFT CITY FD GRACE FD CARIBOU COUNTY BURLEY CITY/N CASSIA RFPD DECLO FPD RAFT RIVER FD OAKLEY FD ALBION FPD ACE FPD CASSIA COUNTY DUBOIS CITY FD CLARK COUNTY ELK RIVER FD OROFINO CITY FD TWIN RIDGE FD PIERCE VFD WEIPPE RURAL RFD SUNNYSIDE FPD GREER FD EVERGREEN VFD	No report No report No report No report No report 18 No report No report	3 1 4 0 0	0 0 0	0 18 1 1 19 0 0 0 0 0 0 0 0 0 0 0	0 11 12 0 0 0 0 0 0 0 0	0 24 22 22 26 0 0	0 19 1 20 0 0	0 0 0 0 0 0 0 0	0 0 0 0 0 0 0 0 0 0 0 0 0 0	0 142 24 166 0 3 3	0.0% 0.3% 0.0% 0.3% 0.0% 0.0%	\$ - \$ 150,765.00 \$ 121,800.00 \$ 272,565.00 \$ - \$ - \$ 255,000.00	13 0 0 3 3 0 0 0 0 0 0 0 0 0 0 0 0 0	0 0 0 0 0 0 0 0 0 0 0 0 0 0 0 0	133 0000 0000 0000000000000000000000000	0 0 0 0 0 0 0 0 0 0 0 0 0 0 0 0 0

37301	SAWTOOTH VALLEY FD	2	21	0	1	0	8	1	0	0	33	0.1%	\$-	0	0	0	(
37305	MACKAY FD	No report															
37315	CLAYTON FD	No report															
	NORTH CUSTER FPD	13	12	0	1	1	7	1	0	1	36	0.1%	\$-	0	0	0	(
	SOUTH CUSTER RURAL FPD	No report		-										-	-		
	CUSTER COUNTY	15	33	0	2	1	15	2	0	1	69	0.1%	\$-	0	0	0	
57	COSTER COONTI	15	33	v	2		15	~ ~	0		03	0.176	φ -		0		
	MOUNTAIN HOME CITY VFD	43	0	4	2	6	14	16	0	0	85	0.2%	\$ 54,160.00	0	0	0	(
39303	GLENNS FERRY/KING HILL FPD	No report															
39334	MOUNTAIN HOME FPD	32	4	2	3	3	8	2	0	0	54	0.1%	\$ 302,650.00	0	0	0	(
39338	ATLANTA RURAL FD	No report															
39	ELMORE COUNTY	75	4	6	5	9	22	18	0	0	139	0.3%	\$ 356,810.00	0	0	0	(
41301	FRANKLIN COUNTY FPD	36	14	2	4	10	31	2		1	100	0.2%	\$ 307,900.00	2	0	0	(
	FRANKLIN COUNTY	36	14	2	4	10	31	2	0	1	100	0.2%	\$ 307,900.00	2	0	0	
41		50	14	2	4	10	31	2	U		100	0.2 /0	φ 307,300.00	2	U	U	
	ST ANTHONY/ S FREMONT FD	No report															
	ISLAND PARK FPD	No report												<u> </u>	L		
	NORTH FREMONT FD	10	0		0	2	1	0	0	0	13	0.0%	\$ 264,000.00	0	0	0	(
43	FREMONT COUNTY	10	0	0	0	2	1	0	0	0	13	0.0%	\$ 264,000.00	0	0	0	(
45301	EMMETT CITY VFD	24	0	2	15	0	5	9	0	0	55	0.1%	\$ 363,500.00	0	0	0	(
	GEM COUNTY FPD #1	24	0		0	0	0	0	0		1	0.1%	\$ 48,000.00	0	1	0	
45334 45339	GEM COUNTY FPD #1 GEM COUNTY FPD #2	1	0		0	0	0	0	0	0	1	0.0%	\$ 48,000.00 \$ 6,000.00	0	1	0	(
										-					0		(
45	GEM COUNTY	27	0	2	15	0	5	9	0	0	58	0.1%	\$ 417,500.00	0	1	0	(
														I			
																	_
	GOODING CITY/RURAL FPD	45	33	0	20	16	31	15	1	0	161	0.3%	\$ 202,900.00	1	0	0	(
47323	HAGERMAN FD	19	12	0	6	3	12	3	0	0	55	0.1%	\$ 34,400.00	0	0	0	(
47335	WENDELL CITY/RURAL FD	84	38	0	37	5	24	5	1	2	196	0.4%	\$ 593,000.00	0	0	1	(
47341	BLISS FD	24	15	0	4	0	6	9	0	0	58	0.1%	\$ 10,000.00	0	0	0	(
	GOODING COUNTY	172	98	0	67	24	73	32	2	2	470	0.9%	\$ 840,300.00	1	0	1	(
49308	GRANGEVILLE CITY/RURAL FD	25	0	0	6	1	4	3	0	0	39	0.1%	\$ 98,400.00	0	0	0	(
			0	0	0		4	5	0	0	33	0.176	φ 30,400.00	0	0	0	l
49335	COTTONWOOD FD	No report															
	WHITEBIRD FD	No report															
49316	ELK CITY FD	No report															
	FERDINAND RURAL/CITY FD	1	0	0	0	0	0	0	0	0	1	0.0%	\$ 200.00	0	0	0	(
49329	STITES FD	No report															
49330	KOOSKIA FD	12	1	0	3	1	5	1	0	0	23	0.0%	\$ 10,401.00	0	0	0	(
49335	COTTONWOOD RURAL FPD	No report															
	RIDGERUNNERS VFPD	No report															
	SALMON RIVER FPD	16	1	0	2	2	1	0	0	0	22	0.0%	\$ 195,600.00	0	1	0	(
	CARROT RIDGE VFD	No report		Ū	-				0	Ű		0.070	φ 100,000.00	Ű		Ŭ	
	RIGGINS FPD	No report															
			0	0	0		0	0	0	0	0	0.00/	A 17 100 00	0	0	0	
	BPC FD	6	0	0	0	0	0	2	0	0	8	0.0%	\$ 17,400.00	0	0	0	(
49370	SECESH MEADOWS FD	NEW	-							-				-			
49	IDAHO COUNTY	60	2	0	11	4	10	6	0	0	93	0.2%	\$ 322,001.00	0	1	0	(
														<u> </u>	L		
51314	ROBERTS FD	No report															
51334	CENTRAL FPD	70	1	0	14	7	7	0	0	1	100	0.2%	\$ 379,460.00	1	0	1	(
51337	HAMER FPD	No report															
51340	WEST JEFFERSON FPD	No report															
	JEFFERSON COUNTY	70	1	0	14	7	7	0	0	1	100	0.2%	\$ 379,460.00	1	0	1	(
				~									.,	1		1	
														1			
									-					<u> </u>			
53201	JEROME CITY FD	51	516	1	69	31	44	38	0	0	759	1.5%	\$ 222,250.00	0	0	0	
				-			_	_								U	(
53333	JEROME RURAL FD	98	12	2	44	14	24	21	0	_	215	0.4%	\$ 1,166,600.00	0	0	1	(
	FIRST SEGREGATION FD	42	18	0	8	22	29	5	0	_	124	0.2%	\$ 117,725.00			0	(
53	JEROME COUNTY	191	546	3	121	67	97	64	0	9	1098	2.2%	\$ 1,506,575.00	0	0	1	(
														L			
55201	COEUR D'ALENE FD	173	4904	11	107	142	160	221	0	33	5,751	11.5%	\$ 1,998,914.00	3	0	1	(
55209	KOOTENAI CNTY HAZ MAT #1	0	0	0	10	43	1	0	0	0	54	0.1%	\$ 221.00	0	0	0	(
	KOOTENAI COUNTY F&R	224	1672	3	128	154	477	78	1	1	2,738	5.5%	\$ 866,200.00	0	0	4	(
	WORLEY FD	24	68	0	4	8	41	9	0	0	154	0.3%	\$ -	0		0	(
		50	217	0	28	15	10	18	0		340	0.7%	\$ 237,000.00	0			(
55338	SPIRIT LAKE FPD			5		18	77		0		1,472	3.0%	\$ 180,608.00	1	0	4	(
	SPIRIT LAKE FPD	83	1204	1													
55342	NORTHERN LAKES FPD	83	1204	1	38		_	45									
55342 55346	NORTHERN LAKES FPD HAUSER LAKE FD	39	64	1	8	13	9	4	0	0	137	0.3%	\$ 10,025.00	12	1	0	(
55342 55346 55352	NORTHERN LAKES FPD HAUSER LAKE FD TIMBERLAKE FPD	39 3	64 16	0	8 9	13 3	9 0	4	0	0	137 32	0.3% 0.1%	\$ 10,025.00 \$ -	12 0	1 0	0	(
55342 55346 55352 55354	NORTHERN LAKES FPD HAUSER LAKE FD TIMBERLAKE FPD MICA-KIDD ISLAND FPD	39 3 11	64 16 35	0 1	8 9 9	13 3 2	9 0 5	4 1 8	0 0 0	0 0 0	137 32 71	0.3% 0.1% 0.1%	\$ 10,025.00 \$ - \$ -	12 0 6	1 0 0	0	(
55342 55346 55352 55354 55360	NORTHERN LAKES FPD HAUSER LAKE FD TIMBERLAKE FPD	39 3	64 16	0	8 9	13 3	9 0	4	0	0 0 0	137 32	0.3% 0.1% 0.1% 0.1%	\$ 10,025.00 \$ - \$ - \$ -	12 0	1 0	0	(



Dial Decomparit Decomparit <th></th>																		
Dial Dial <thdial< th=""> Dial Dial <thd< td=""><td>57301</td><td>MOSCOW CITY RURAL FD</td><td>23</td><td>0</td><td>1</td><td>9</td><td>2</td><td>6</td><td>59</td><td>0</td><td>0</td><td>100</td><td>0.2%</td><td>\$ 45,670.00</td><td>0</td><td>2</td><td>0</td><td>0</td></thd<></thdial<>	57301	MOSCOW CITY RURAL FD	23	0	1	9	2	6	59	0	0	100	0.2%	\$ 45,670.00	0	2	0	0
Diff Dirac. W0 Dira. W0 <thdira. th="" w0<=""> <thdira. td="" w<=""><td>57306</td><td>KENDRICK VFP</td><td>No report</td><td></td><td></td><td></td><td></td><td></td><td></td><td></td><td></td><td></td><td></td><td></td><td></td><td></td><td></td><td></td></thdira.></thdira.>	57306	KENDRICK VFP	No report															
DTALE PROVE PROVE <th< td=""><td>57307</td><td>JULIAETTA VFD</td><td>No report</td><td></td><td></td><td></td><td></td><td></td><td></td><td></td><td></td><td></td><td></td><td></td><td></td><td></td><td></td><td></td></th<>	57307	JULIAETTA VFD	No report															
STADE EXPANCE CARLEY I	57309	BOVILL VFD	No report															
STAD TOY CUTYNENAL FO S I O G	57336	POTLATCH RURAL FPD	No report															
STALE CALAY FPO 110 73 1 73 0 0 0 0 0 0 100 100 0 100 0	57338	GENESEE RURAL/COMM FD	No report															
97 101 91 1 9 <td>57340</td> <td>TROY CITY/RURAL FD</td> <td>5</td> <td>1</td> <td>0</td> <td>0</td> <td>0</td> <td>0</td> <td>0</td> <td>0</td> <td>0</td> <td>6</td> <td>0.0%</td> <td>\$ 5,000.00</td> <td>0</td> <td>0</td> <td>0</td> <td>0</td>	57340	TROY CITY/RURAL FD	5	1	0	0	0	0	0	0	0	6	0.0%	\$ 5,000.00	0	0	0	0
Image: constraint of participant is a strain of partin of participant is a strain of participant is a stra	57342	DEARY FPD	10	73	0	0	0	0	0	0	0	83	0.2%	\$ 9,000.00	1	5	0	0
Signal Description Numport Image: Signal Autopic Sig	57	LATAH COUNTY	38	74	1	9	2	6	59	0	0	189	0.4%	\$ 59,670.00	1	7	0	0
Signal Description Numport Image: Signal Autopic Sig																		
Signal Description Numport Image: Signal Autopic Sig																		
Dista Bioscher Lie Visp No report Image: Second	59301	LEMHI COUNTY FPD #1- CITY	14	0	0	0	0	0	0	0	1	15	0.0%	\$ 86,000.00	0	0	0	0
Ditol Lik ERD PPD No epont 4 1 0 1 0 1 0			No report															
S1315 LACORE FD 6 0 0 <t< td=""><td></td><td></td><td></td><td></td><td></td><td></td><td></td><td></td><td></td><td></td><td></td><td></td><td></td><td></td><td></td><td></td><td></td><td></td></t<>																		
93300 BMACCUARY PROF 1 0	59315	LEADORE FD		1	0	1	0	0	0	0	0	6	0.0%	\$ 25,500,00	0	0	0	0
SHALE NOTH FORM FPD Ne report I <td></td> <td></td> <td></td> <td></td> <td></td> <td></td> <td>0</td> <td>0</td> <td>0</td> <td></td> <td></td> <td></td> <td></td> <td></td> <td></td> <td>0</td> <td></td> <td>0</td>							0	0	0							0		0
9344 Relevance (PD 1 0 1 0 1 0 1 0 1 0 1 0 1 0 1 0 1 0 1 0 1 0 1 0 1 0						-	-		-	-		-			-	-	-	-
SB EMM COUNTY 27 1 0 1 0 0 0 1 30 0.51 124,50.00 0 </td <td></td> <td></td> <td>1</td> <td>0</td> <td>0</td> <td>0</td> <td>0</td> <td>0</td> <td>0</td> <td>0</td> <td>0</td> <td>1</td> <td>0.0%</td> <td>s -</td> <td>0</td> <td>0</td> <td>0</td> <td>0</td>			1	0	0	0	0	0	0	0	0	1	0.0%	s -	0	0	0	0
Internet			27				-	0	ů					\$ 124 500 00		ů	0	0
01000 EUBRES FD No regort I			27		•		v		v	v		50	0.170	φ 124,000.00	v	v	Ű	Ū
01000 EUBRES FD No regort I	61304	CRAIGMONT FD	No report															
11000 MNRCHESTER FD 7 0																		
1110 MARPERGE FOD No. No. No.			7	0	0	0	1	0	0	0	0	p	0.0%	\$ 500,000,00	0	0	0	0
11314 CAMMAH RURAL VPD 10 0 0 11 0 0 11 0 <td></td> <td></td> <td>No report</td> <td>0</td> <td>5</td> <td>J</td> <td></td> <td>0</td> <td>5</td> <td>J</td> <td>J</td> <td>0</td> <td>0.076</td> <td>÷ 500,000.00</td> <td></td> <td>0</td> <td>0</td> <td>0</td>			No report	0	5	J		0	5	J	J	0	0.076	÷ 500,000.00		0	0	0
etal Lewis Country 23 0 0 1 9 0 28 0.18 9 0.0 0 <td></td> <td></td> <td></td> <td>0</td> <td>0</td> <td></td> <td>~</td> <td>4</td> <td>0</td> <td>0</td> <td>0</td> <td>10</td> <td>0.0%</td> <td>¢ 404.000.00</td> <td>0</td> <td>0</td> <td>0</td> <td>~</td>				0	0		~	4	0	0	0	10	0.0%	¢ 404.000.00	0	0	0	~
Some DETRIPCH PD No mport							0	1	-							Ū	-	0
SSNB BICHPELD FD NR Apport N				J	U	1	1	1	U	U	U	20	U. 1%	Ψ 324,900.00	, v	0	U	U
B333 WCOB RIVER FPD No Report				~		~				~	~		0.00	¢ 55.000.00			_	
SLINGQLN GOUNTY 2 0				0	0	U	0	0	0	U	0	2	0.0%	ə 55,000.00	U	U	U	0
Control Contro <thcontrol< th=""> <thcontrol< th=""> <thco< td=""><td></td><td></td><td></td><td></td><td></td><td></td><td></td><td></td><td></td><td></td><td></td><td></td><td>0.00/</td><td></td><td>_</td><td>_</td><td></td><td></td></thco<></thcontrol<></thcontrol<>													0.00/		_	_		
Second Country 69 13 5 77 29 50 34 0 0 77 0.5% \$ 645,980.00 0 <	63		2	0	0	0	0	0	0	0	0	2	0.0%	ə 55,000.00	0	0	0	0
Second Country 69 13 5 77 29 50 34 0 0 77 0.5% \$ 645,980.00 0 <																		
Second Country 69 13 5 77 29 50 34 0 0 77 0.5% \$ 645,980.00 0 <																		
CTUC CTUC <th< td=""><td></td><td></td><td></td><td></td><td></td><td></td><td></td><td></td><td></td><td></td><td></td><td></td><td></td><td></td><td></td><td>-</td><td></td><td>0</td></th<>																-		0
6734 WEST END FPD 30 01 12 1 1 03 0.2% \$ 10.050.00 <	65	MADISON COUNTY	69	13	5	77	29	50	34	0	0	277	0.6%	\$ 645,980.00	0	0	0	0
6734 WEST END FPD 30 01 12 1 1 03 0.2% \$ 10.050.00 <																		
6734 WEST END FPD 30 01 12 1 1 03 0.2% \$ 10.050.00 <																		
67336 MORTH SIDE FD 4 0	67301	RUPERT CITY FD					7	5	5				0.1%		13	3	0	0
6730 EAST HEYBURN FD 44 1 0 5 2 10 8 0 1 71 0.1% \$ 11000000 2 0 0 0 0 17 0.1% \$ 11000000 2 0 0 0 0 0 17 0.1% \$ 11000000 2 0 0 0 0 0 17 0.1% \$ 1000000 15 3 0 <th< td=""><td></td><td></td><td>30</td><td>18</td><td></td><td></td><td>0</td><td>19</td><td>12</td><td></td><td></td><td></td><td></td><td></td><td></td><td>0</td><td>0</td><td>0</td></th<>			30	18			0	19	12							0	0	0
67337 EAST END FD 66 3 0 2 0 4 6 0 0 71 0.15 \$ 21262.00.0 15 3 0 <	67335	NORTH SIDE FD	4	0	0	0	0	0	0	0	0	4	0.0%	\$ 97,000.00	0	0	0	0
If with the second se	67336	HEYBURN FD	44	1	0	5	2	10	8	0	1	71	0.1%	\$ 116,000.00	2	0	0	0
Image: constraint of the second sec							0	4						\$ 216,200.00		0	0	0
63096 LAPWAI ED No report No	67	MINIDOKA COUNTY	149	28	3	24	9	38	31	1	2	285	0.6%	\$ 505,500.00	15	3	0	0
63096 LAPWAI ED No report No																		
63096 LAPWAI ED No report No																		
68311 CLUDESACE FD No report																		
68333 BIG CANYON PPD No report Image: state	69201	LEWISTON CITY FD	88	1	8	24	16	62	93	0	0	292	0.6%	\$ 1,565,530.00	6	0	1	0
69 NEZ PERCE COUNTY 88 1 8 24 16 62 93 0 9 292 0.6% \$ 1,565,530.00 6 0 1 0 71301 ONEIDA COUNTY VFD No report				1	8	24	16	62	93	0	0	292	0.6%	\$ 1,565,530.00	6	0	1	0
Image: constraint of the second sec	69306	LAPWAI FD	No report	1	8	24	16	62	93	0	0	292	0.6%	\$ 1,565,530.00	6	0	1	0
71 ONEIDA COUNTY 0	69306 69311	LAPWAI FD CULDESAC FD	No report No report	1	8	24	16	62	93	0	0	292	0.6%	\$ 1,565,530.00	6	0	1	0
71 ONEIDA COUNTY 0	69306 69311 69333	LAPWAI FD CULDESAC FD BIG CANYON FPD	No report No report No report													0	1	0
71 ONEIDA COUNTY 0	69306 69311 69333	LAPWAI FD CULDESAC FD BIG CANYON FPD	No report No report No report													0	1	0
Amount of the second	69306 69311 69333	LAPWAI FD CULDESAC FD BIG CANYON FPD	No report No report No report													0	1	0
73334 HOMEDALE FPD No report Image: constraint of the second secon	69306 69311 69333 69	LAPWAI FD CULDESAC FD BIG CANYON FPD NEZ PERCE COUNTY	No report No report No report 88													0 0	1	0
73334 HOMEDALE FPD No report Image: constraint of the second secon	69306 69311 69333 69 71301	LAPWAI FD CULDESAC FD BIG CANYON FPD NEZ PERCE COUNTY ONEIDA COUNTY VFD	No report No report 88 No report	1	8	24				0	0	292	0.6%	\$ 1,565,530.00	6	0	1	0
73334 HOMEDALE FPD No report Image: constraint of the second secon	69306 69311 69333 69 71301	LAPWAI FD CULDESAC FD BIG CANYON FPD NEZ PERCE COUNTY ONEIDA COUNTY VFD	No report No report 88 No report	1	8	24				0	0	292	0.6%	\$ 1,565,530.00	6	0 0 0	1	0
73334 HOMEDALE FPD No report Image: constraint of the second secon	69306 69311 69333 69 71301	LAPWAI FD CULDESAC FD BIG CANYON FPD NEZ PERCE COUNTY ONEIDA COUNTY VFD	No report No report 88 No report	1	8	24				0	0	292	0.6%	\$ 1,565,530.00	6	0	1	0
73338 GRAND VIEW RURAL FD 8 0 <td>69306 69311 69333 69 71301 71301 71</td> <td>LAPWAI FD CULDESAC FD BIG CANYON FPD NEZ PERCE COUNTY ONEIDA COUNTY VFD ONEIDA COUNTY VFD</td> <td>No report No report 88 No report 0</td> <td>1</td> <td>8</td> <td>24</td> <td></td> <td></td> <td></td> <td>0</td> <td>0</td> <td>292</td> <td>0.6%</td> <td>\$ 1,565,530.00</td> <td>6</td> <td>0</td> <td>1</td> <td>0</td>	69306 69311 69333 69 71301 71301 71	LAPWAI FD CULDESAC FD BIG CANYON FPD NEZ PERCE COUNTY ONEIDA COUNTY VFD ONEIDA COUNTY VFD	No report No report 88 No report 0	1	8	24				0	0	292	0.6%	\$ 1,565,530.00	6	0	1	0
73340 BRUNEAU FD Not reportir Image: constraint of the second seco	69306 69311 69333 69 71301 71 73336	LAPWAI FD CULDESAC FD BIG CANYON FPD MEZ PERCE COUNTY ONEIDA COUNTY VFD ONEIDA COUNTY VFD ONEIDA COUNTY MARSING CITY FPD	No report No report 88 No report 0 No report	1	8	24				0	0	292	0.6%	\$ 1,565,530.00	6	0	1	0
73342 MURPHY-REYNOLDS-WILSON FD 8 0 <t< td=""><td>69306 69311 69333 69 71301 71 73336 73334</td><td>LAPWAI FD CULDESAC FD BIG CANYON FPD MEZ PERCE COUNTY ONEIDA COUNTY VFD ONEIDA COUNTY VFD ONEIDA COUNTY MARSING CITY FPD HOMEDALE FPD</td><td>No report No report 88 No report 0 No report</td><td>0</td><td>0</td><td>24 0</td><td></td><td></td><td></td><td>0</td><td>0</td><td>292</td><td>0.6%</td><td>\$ 1,565,530.00 \$ -</td><td>6</td><td>0 0 0 0</td><td>1 1 1 0 0</td><td>0 0 0</td></t<>	69306 69311 69333 69 71301 71 73336 73334	LAPWAI FD CULDESAC FD BIG CANYON FPD MEZ PERCE COUNTY ONEIDA COUNTY VFD ONEIDA COUNTY VFD ONEIDA COUNTY MARSING CITY FPD HOMEDALE FPD	No report No report 88 No report 0 No report	0	0	24 0				0	0	292	0.6%	\$ 1,565,530.00 \$ -	6	0 0 0 0	1 1 1 0 0	0 0 0
73 OWYHEE COUNTY 16 0	69306 69311 69333 69 71301 71 73336 73334 73338	LAPWAI FD CULDESAC FD BIG CANYON FPD MEZ PERCE COUNTY ONEIDA COUNTY VFD ONEIDA COUNTY VFD ONEIDA COUNTY MARSING CITY FPD HOMEDALE FPD GRAND VIEW RURAL FD	No report No report 88 No report 0 No report No report No report 8	0	0	24 0				0	0	292	0.6%	\$ 1,565,530.00 \$ -	6	0	1 1 0 0	0 0 0
PAYETTE CITY/RURAL FD 93 8 0 2 1	69306 69311 69333 69 71301 71301 713336 73336 73334 73338 73340	LAPWAI FD CULDESAC FD BIG CANYON FPD NEZ PERCE COUNTY ONEIDA COUNTY VFD ONEIDA COUNTY VFD ONEIDA COUNTY MARSING CITY FPD HOMEDALE FPD GRAND VIEW RURAL FD BRUNEAU FD	No report No report 88 No report 0 No report No report 8 No report 8	1 0	8 0	24 0				0	0	292 0 0	0.6% 0.0%	\$ 1,565,530.00 \$ - \$ 33,000.00	6 0	0 0 0 0	0	0 0 0
75302 FRUITLAND FD 33 0 1 4 4 3 8 0 1 54 0.1% \$ 295,726.00 0 0 1 0 <	69306 69311 69333 69 71301 71 301 71 336 73334 73338 73340 73342	LAPWAI FD CULDESAC FD BIG CANYON FPD MEZ PERCE COUNTY ONEIDA COUNTY VFD ONEIDA COUNTY VFD ONEIDA COUNTY MARSING CITY FPD HOMEDALE FPD GRAND VIEW RURAL FD BRUNEAU FD MURPHY-REYNOLDS-WILSON FD	No report No report 88 No report 0 No report No report No report 8 Not reportir 8	0	0	24 24 0 0	16 0 0	62 0 0	93 93 0 0	0 0 0	0 0 0	292 0 0	0.6% 0.0% 0.0%	\$ 1,565,530.00 \$ - \$ 33,000.00 \$ 1,250.00	6 0 0	-	0	0 0 0
75302 FRUITLAND FD 33 0 1 4 4 3 8 0 1 54 0.1% \$ 295,726.00 0 0 1 0 <	69306 69311 69333 69 71301 71 301 71 336 73334 73338 73340 73342	LAPWAI FD CULDESAC FD BIG CANYON FPD MEZ PERCE COUNTY ONEIDA COUNTY VFD ONEIDA COUNTY VFD ONEIDA COUNTY MARSING CITY FPD HOMEDALE FPD GRAND VIEW RURAL FD BRUNEAU FD MURPHY-REYNOLDS-WILSON FD	No report No report 88 No report 0 No report No report No report 8 Not reportir 8	0	0	24 24 0 0	16 0 0	62 0 0	93 93 0 0	0 0 0	0 0 0	292 0 0	0.6% 0.0% 0.0%	\$ 1,565,530.00 \$ - \$ 33,000.00 \$ 1,250.00	6 0 0	-	0	0 0 0
75302 FRUITLAND FD 33 0 1 4 4 3 8 0 1 54 0.1% \$ 295,726.00 0 0 1 0 <	69306 69311 69333 69 71301 71 301 71 336 73334 73338 73340 73342	LAPWAI FD CULDESAC FD BIG CANYON FPD MEZ PERCE COUNTY ONEIDA COUNTY VFD ONEIDA COUNTY VFD ONEIDA COUNTY MARSING CITY FPD HOMEDALE FPD GRAND VIEW RURAL FD BRUNEAU FD MURPHY-REYNOLDS-WILSON FD	No report No report 88 No report 0 No report No report No report 8 Not reportir 8	0	0	24 24 0 0	16 0 0	62 0 0	93 93 0 0	0 0 0	0 0 0	292 0 0	0.6% 0.0% 0.0%	\$ 1,565,530.00 \$ - \$ 33,000.00 \$ 1,250.00	6 0 0	-	0	0 0 0
75303 NEW PLYMOUTH FD No report Image: constraint of the system of	69306 69311 69333 69 71301 71301 71301 73336 73334 73338 73340 73342 73	LAPWAI FD CULDESAC FD BIG CANYON FPD NEZ PERCE COUNTY ONEIDA COUNTY VFD ONEIDA COUNTY VFD ONEIDA COUNTY MARSING CITY FPD HOMEDALE FPD GRAND VIEW RURAL FD BRUNEAU FD MURPHY-REYNOLDS-WILSON FD OWYHEE COUNTY	No report No report 88 No report 0 No report No report No report 8 No report 8 No report 16	0 0 0 0 0	0 0 0 0 0	24 0 0 0 0 0	16 0 0 0 0	62 0 0 0 0	93 0 0 0 0 0	0 0 0 0 0	0 0 0 0	292 0 8 8 16	0.6% 0.0% 0.0% 0.0%	\$ 1,565,530.00 \$	6 0 0 0	0	0 0 0	0 0 0 0
75 PAYETTE COUNTY 126 8 1 31 23 11 16 3 4 223 0.4% \$ 1,483,636.00 0 0 1 0 77302 AMERICAN FALLS FD 12 0 0 2 0 1 4 0 0 19 0.0% \$ 33,000.00 1 0 <	69306 69311 69333 69 71301 71301 73336 73334 73338 73340 73342 73340 73342 73340	LAPWAI FD CULDESAC FD BIG CANYON FPD MEZ PERCE COUNTY ONEIDA COUNTY VFD ONEIDA COUNTY VFD ONEIDA COUNTY MARSING CITY FPD HOMEDALE FPD GRAND VIEW RURAL FD BRUNEAU FD MURPHY-REYNOLDS-WILSON FD OWYHEE COUNTY PAYETTE CITY/RURAL FD	No report No report No report 88 No report No report No report No report 8 Not reporti 8 16 93	0 0 0 0 8	0 0 0 0 0	24 0 0 0 0 27	16 0 0 0 0	62 0 0 0 0	93 0 0 0 0 0 8	0 0 0 0 0 3	0 0 0 0 0 3	292 0 0 8 8 8 16 169	0.6% 0.0% 0.0% 0.0% 0.0%	\$ 1,565,530.00 \$ - \$ 33,000.00 \$ 1,250.00 \$ 34,250.00 \$ 34,250.00 \$ 34,250.00 \$ 34,250.00	6 0 0 0 0 0	0	0 0 0	0 0 0 0
77302 AMERICAN FALLS FD 12 0 0 2 0 1 4 0 0 19 0.0% \$ 33,000.00 1 0	69306 69311 69333 69 71301 71301 73336 73334 73338 73334 73340 73342 73340 73342 73340 73342 73340	LAPWAI FD CULDESAC FD BIG CANYON FPD MEZ PERCE COUNTY ONEIDA COUNTY VFD ONEIDA COUNTY VFD ONEIDA COUNTY MARSING CITY FPD HOMEDALE FPD GRAND VIEW RURAL FD BRUNEAU FD MURPHY-REYNOLDS-WILSON FD OWYHEE COUNTY PAYETTE CITY/RURAL FD FRUITLAND FD	No report No report 88 No report 0 No report No report No report 8 Not reportir 8 Not reportir 16 93 33	0 0 0 0 8	0 0 0 0 0	24 0 0 0 0 27	16 0 0 0 0	62 0 0 0 0	93 0 0 0 0 0 8	0 0 0 0 0 3	0 0 0 0 0 3	292 0 0 8 8 8 16 169	0.6% 0.0% 0.0% 0.0% 0.0%	\$ 1,565,530.00 \$ - \$ 33,000.00 \$ 1,250.00 \$ 34,250.00 \$ 34,250.00 \$ 34,250.00 \$ 34,250.00	6 0 0 0 0 0	0	0 0 0 0 0	0 0 0 0 0 0 0
77306 ROCKLAND RURAL FD (No Activity) 0	69306 69311 69333 69 71301 71 73336 73334 73334 73334 73342 73 75301 75301 75302	LAPWAI FD CULDESAC FD BIG CANYON FPD NEZ PERCE COUNTY ONEIDA COUNTY VFD ONEIDA COUNTY VFD ONEIDA COUNTY MARSING CITY FPD HOMEDALE FPD GRAND VIEW RURAL FD BRUNEAU FD MURPHY-REYNOLDS-WILSON FD OWYHEE COUNTY PAYETTE CITY/RURAL FD FRUITLAND FD NEW PLYMOUTH FD	No report No report No report 88 No report 0 No report 8 No report 8 No report 16 93 33 No report	0 0 0 0 0 0 0 0 0	0 0 0 0 0 0	24 0 0 0 0 0 0 0 0 4	0 0 0 0 0 0 0 19 4	62 0 0 0 0 8 3	93 93 0 0 0 0 0 8 8 8 8	0 0 0 0 0 0 0	0 0 0 0 0 0 3 1	292 0 0 8 8 8 16 169 54	0.6% 0.0% 0.0% 0.0% 0.0% 0.3% 0.1%	\$ 1,565,530.00 \$	6 0 0 0 0 0 0 0 0	0 0 0	0 0 0 0 0	0 0 0 0 0 0 0 0 0 0
77306 ROCKLAND RURAL FD (No Activity) 0	69306 69311 69333 69 71301 71 73336 73334 73334 73334 73342 73 75301 75301 75302	LAPWAI FD CULDESAC FD BIG CANYON FPD NEZ PERCE COUNTY ONEIDA COUNTY VFD ONEIDA COUNTY VFD ONEIDA COUNTY MARSING CITY FPD HOMEDALE FPD GRAND VIEW RURAL FD BRUNEAU FD MURPHY-REYNOLDS-WILSON FD OWYHEE COUNTY PAYETTE CITY/RURAL FD FRUITLAND FD NEW PLYMOUTH FD	No report No report No report 88 No report 0 No report 8 No report 8 No report 16 93 33 No report	0 0 0 0 0 0 0 0 0	0 0 0 0 0 0	24 0 0 0 0 0 0 0 0 4	0 0 0 0 0 0 0 19 4	62 0 0 0 0 8 3	93 93 0 0 0 0 0 8 8 8 8	0 0 0 0 0 0 0	0 0 0 0 0 0 3 1	292 0 0 8 8 8 16 169 54	0.6% 0.0% 0.0% 0.0% 0.0% 0.3% 0.1%	\$ 1,565,530.00 \$	6 0 0 0 0 0 0 0 0	0 0 0	0 0 0 0 0	0 0 0 0 0 0 0 0 0 0 0 0 0
77306 ROCKLAND RURAL FD (No Activity) 0	69306 69311 69333 69 71301 71 73336 73334 73334 73334 73342 73 75301 75301 75302	LAPWAI FD CULDESAC FD BIG CANYON FPD NEZ PERCE COUNTY ONEIDA COUNTY VFD ONEIDA COUNTY VFD ONEIDA COUNTY MARSING CITY FPD HOMEDALE FPD GRAND VIEW RURAL FD BRUNEAU FD MURPHY-REYNOLDS-WILSON FD OWYHEE COUNTY PAYETTE CITY/RURAL FD FRUITLAND FD NEW PLYMOUTH FD	No report No report No report 88 No report 0 No report 8 No report 8 No report 16 93 33 No report	0 0 0 0 0 0 0 0 0	0 0 0 0 0 0	24 0 0 0 0 0 0 0 0 4	0 0 0 0 0 0 0 19 4	62 0 0 0 0 8 3	93 93 0 0 0 0 0 8 8 8 8	0 0 0 0 0 0 0	0 0 0 0 0 0 3 1	292 0 0 8 8 8 16 169 54	0.6% 0.0% 0.0% 0.0% 0.0% 0.3% 0.1%	\$ 1,565,530.00 \$	6 0 0 0 0 0 0 0 0	0 0 0	0 0 0 0 0	0 0 0 0 0 0 0 0 0 0 0 0
77306 ROCKLAND RURAL FD (No Activity) 0	69306 69311 69333 69 71301 71 73336 73334 73334 73334 73342 73 75301 75301 75302	LAPWAI FD CULDESAC FD BIG CANYON FPD NEZ PERCE COUNTY ONEIDA COUNTY VFD ONEIDA COUNTY VFD ONEIDA COUNTY MARSING CITY FPD HOMEDALE FPD GRAND VIEW RURAL FD BRUNEAU FD MURPHY-REYNOLDS-WILSON FD OWYHEE COUNTY PAYETTE CITY/RURAL FD FRUITLAND FD NEW PLYMOUTH FD	No report No report No report 88 No report 0 No report 8 No report 8 No report 16 93 33 No report	0 0 0 0 0 0 0 0 0	0 0 0 0 0 0	24 0 0 0 0 0 0 0 0 4	0 0 0 0 0 0 0 19 4	62 0 0 0 0 8 3	93 93 0 0 0 0 0 8 8 8 8	0 0 0 0 0 0 0	0 0 0 0 0 0 3 1	292 0 0 8 8 8 16 169 54	0.6% 0.0% 0.0% 0.0% 0.0% 0.3% 0.1%	\$ 1,565,530.00 \$	6 0 0 0 0 0 0 0 0	0 0 0	0 0 0 0 0	0 0 0 0 0 0 0 0 0 0 0 0 0
77300 AMERICAN FALLS RURAL FD 22 14 2 0 4 2 0 44 0.1% \$ 561,000.00 0	69306 69311 69333 69 71301 71301 73336 73334 73338 73334 73334 73342 73342 75302 75302 75302 75303 75	LAPWAI FD CULDESAC FD BIG CANYON FPD NEZ PERCE COUNTY ONEIDA COUNTY VFD ONEIDA COUNTY VFD ONEIDA COUNTY MARSING CITY FPD HOMEDALE FPD GRAND VIEW RURAL FD BRUNEAU FD MURPHY-REYNOLDS-WILSON FD OWYHEE COUNTY PAYETTE CITY/RURAL FD FRUITLAND FD NEW PLYMOUTH FD PAYETTE COUNTY	No report No report No report 0 0 No report No report 8 No report 8 16 93 333 No report 126	0 0 0 0 0 8 8 8 8	0 0 0 0 0 1 1	24 0 0 0 0 0 0 277 4 31	0 0 0 0 0 0 0 0 0 0 0 0 0 0 0 0 0 0 0	62 0 0 0 0 8 3	93 93 0 0 0 0 0 8 8 8 8	0 0 0 0 0 0 0 0 0 0 0 0 0 0 0 0 0 0 0	0 0 0 0 0 0 3 3 1 4	292 0 0 8 8 8 16 169 54 223	0.6% 0.0% 0.0% 0.0% 0.0% 0.3% 0.1% 0.4%	\$ 1,565,530.00 \$	6 0 0 0 0 0 0 0 0 0 0 0	0 0 0	0 0 0 0 1 0 1	0 0 0 0 0 0 0 0 0 0 0
77 POWER COUNTY 34 14 0 4 0 5 6 0 63 0.1% \$ 594,000.00 1 0 <th< td=""><td>69306 69311 69333 69 71301 71301 73336 73334 73336 73334 73340 73342 73340 75301 75302 75301 75302 75502 75502</td><td>LAPWAI FD CULDESAC FD BIG CANYON FPD NEZ PERCE COUNTY ONEIDA COUNTY VFD ONEIDA COUNTY VFD ONEIDA COUNTY MARSING CITY FPD HOMEDALE FPD GRAND VIEW RURAL FD BRUNEAU FD MURPHY-REYNOLDS-WILSON FD OWYHEE COUNTY PAYETTE CITY/RURAL FD FRUITLAND FD NEW PLYMOUTH FD PAYETTE COUNTY AMERICAN FALLS FD</td><td>No report No report No report 88 0 0 0 0 0 0 0 0 0 0 0 0 0 0 0 0 0 0</td><td>1 0 0 0 0 0 0 0 0 0 0 0 0 0 0 0 0 0 0 0</td><td>8 0 0 0 0 0 0 1 1 1</td><td>24 0 0 0 0 0 0 277 4 31 31</td><td>0 0 0 0 0 0 0 0 0 0 0 0 0 0 0 0 0 0 0</td><td>62 0 0 0 0 8 3</td><td>93 93 0 0 0 0 0 8 8 8 8</td><td>0 0 0 0 0 0 3 3 0 0</td><td>0 0 0 0 0 0 0 3 3 1 4 4</td><td>292 0 0 8 8 169 54 223 223</td><td>0.6% 0.0% 0.0% 0.0% 0.3% 0.1% 0.4%</td><td>\$ 1,565,530.00 \$</td><td>6 0 0 0 0 0 0 0 0 0 0 0 0 0 0 0</td><td>0 0 0 0</td><td>0 0 0 0 1 0 1 0 0</td><td>0 0 0 0 0 0 0 0 0 0 0 0 0 0 0 0 0 0 0</td></th<>	69306 69311 69333 69 71301 71301 73336 73334 73336 73334 73340 73342 73340 75301 75302 75301 75302 75502 75502	LAPWAI FD CULDESAC FD BIG CANYON FPD NEZ PERCE COUNTY ONEIDA COUNTY VFD ONEIDA COUNTY VFD ONEIDA COUNTY MARSING CITY FPD HOMEDALE FPD GRAND VIEW RURAL FD BRUNEAU FD MURPHY-REYNOLDS-WILSON FD OWYHEE COUNTY PAYETTE CITY/RURAL FD FRUITLAND FD NEW PLYMOUTH FD PAYETTE COUNTY AMERICAN FALLS FD	No report No report No report 88 0 0 0 0 0 0 0 0 0 0 0 0 0 0 0 0 0 0	1 0 0 0 0 0 0 0 0 0 0 0 0 0 0 0 0 0 0 0	8 0 0 0 0 0 0 1 1 1	24 0 0 0 0 0 0 277 4 31 31	0 0 0 0 0 0 0 0 0 0 0 0 0 0 0 0 0 0 0	62 0 0 0 0 8 3	93 93 0 0 0 0 0 8 8 8 8	0 0 0 0 0 0 3 3 0 0	0 0 0 0 0 0 0 3 3 1 4 4	292 0 0 8 8 169 54 223 223	0.6% 0.0% 0.0% 0.0% 0.3% 0.1% 0.4%	\$ 1,565,530.00 \$	6 0 0 0 0 0 0 0 0 0 0 0 0 0 0 0	0 0 0 0	0 0 0 0 1 0 1 0 0	0 0 0 0 0 0 0 0 0 0 0 0 0 0 0 0 0 0 0
79234 SHOSHONE FPD #2 - KELLOGG 75 442 5 32 24 113 22 0 3 716 1.4% \$ 365,165.00 1 0	69306 69311 69333 69 71301 71301 73336 73336 73336 73336 73337 73338 73340 73342 75301 75302 75303 75 75303 75	LAPWAI FD CULDESAC FD BIG CANYON FPD NEZ PERCE COUNTY ONEIDA COUNTY VFD ONEIDA COUNTY VFD ONEIDA COUNTY VFD ONEIDA COUNTY MARSING CITY FPD HOMEDALE FPD GRAND VIEW RURAL FD BRUNEAU FD MURPHY-REVNOLDS-WILSON FD OWYHEE COUNTY PAYETTE CITY/RURAL FD FRUITLAND FD NEW PLYMOUTH FD PAYETTE COUNTY AMERICAN FALLS FD ROCKLAND RURAL FD (NO ACtivity)	No report No report No report 88 No report 0 No report 8 No report 8 No report 8 16 9 3 3 3 3 No report 126 2 0	0 0 0 0 0 0 0 0 0 0 0 0 0 0 0 0 0 0 0	8 0 0 0 0 0 0 1 1 1	24 0 0 0 0 0 0 0 0 0 0 0 0 0 0 0 0 0 0 0	16 0 0 0 0 0 0 0 0 0 0 0 0 0 0 0 0 0 0 0	62 0 0 0 0 8 3	93 0 0 0 0 0 0 0 0 0 0 0 0 0 0 0 0 0 0 0	0 0 0 0 0 0 0 0 0 0 0 0 0 0 0	0 0 0 0 0 0 0 0 0 0 0 0 0 0 0 0 0	292 0 0 8 8 16 169 54 223 223 199 0	0.6% 0.0% 0.0% 0.0% 0.1% 0.1% 0.4%	\$ 1,565,530.00 \$		0 0 0 0 0	0 0 0 0 0 1 0 1 1 0 0 0 0 0	
79236 SHOSHONE CTY FPD #1-OSBURN 27 342 0 9 10 37 10 0 0 435 0.9% \$ 101,540.00 1 0 <t< td=""><td>69306 69311 69333 69 71301 71301 73336 73334 73338 73338 73338 73342 73342 73342 75301 75301 75302 75303 75302 75303 75302 775306 777306</td><td>LAPWAI FD CULDESAC FD BIG CANYON FPD NEZ PERCE COUNTY ONEIDA COUNTY VFD ONEIDA COUNTY VFD ONEIDA COUNTY VFD ONEIDA COUNTY MARSING CITY FPD HOMEDALE FPD GRAND VIEW RURAL FD BRUNEAU FD MURPHY-REYNOLDS-WILSON FD OWYHEE COUNTY PAYETTE CITY/RURAL FD FRUITLAND FD NEW PLYMOUTH FD PAYETTE COUNTY AMERICAN FALLS FD ROCKLAND RURAL FD (No Activity) AMERICAN FALLS RURAL FD</td><td>No report No report No report 88 No report 0 No report 8 No report 8 No report 8 16 9 3 3 3 3 No report 126 0 0 22</td><td>0 0 0 0 0 0 0 8 8 8 8 8 8 0 0 0 0 14</td><td>8 0 0 0 0 0 0 1 1 1 0 0 0</td><td>24 0 0 0 0 0 0 0 0 0 0 0 0 0 0 0 0 2 27 7 4 4 31 31 2 2 0 0 2 2</td><td>0 0 0 0 0 0 0 0 0 0 0 0 0 0 0 0 0 0 0</td><td>62 0 0 0 0 8 3</td><td>93 93 0 0 0 0 0 0 0 0 0 0 0 0 0 0 0 0 0</td><td>0 0 0 0 0 0 0 0 0 0 0 0 0 0 0 0 0 0 0</td><td>0 0 0 0 0 0 0 0 0 0 0 0 0 0 0 0 0 0</td><td>292 0 0 8 8 8 16 169 54 223 223 19 9 0 0 44</td><td>0.6% 0.0% 0.0% 0.0% 0.3% 0.1% 0.4% 0.0% 0.1%</td><td>\$ 1,565,530.00 \$ 1,565,530.00 \$ 33,000.00 \$ 1,250.00 \$ 1,250.00 \$ 1,250.00 \$ 34,250.00 \$ 34,250.00 \$ 1,187,910.00 \$ 295,726.00 \$ 1,483,636.00 \$ 33,000.00 \$ 34,250.00 \$ 5,726.00 \$ 5,72</td><td>6 0 0 0 0 0 0 0 0 0 0 0 0 0</td><td>0 0 0 0 0 0 0 0 0 0</td><td>0 0 0 0 1 0 1 0 1 0 0 0 0 0 0 0</td><td>0 0 0 0 0 0 0 0 0 0 0 0 0 0 0 0 0 0</td></t<>	69306 69311 69333 69 71301 71301 73336 73334 73338 73338 73338 73342 73342 73342 75301 75301 75302 75303 75302 75303 75302 775306 777306	LAPWAI FD CULDESAC FD BIG CANYON FPD NEZ PERCE COUNTY ONEIDA COUNTY VFD ONEIDA COUNTY VFD ONEIDA COUNTY VFD ONEIDA COUNTY MARSING CITY FPD HOMEDALE FPD GRAND VIEW RURAL FD BRUNEAU FD MURPHY-REYNOLDS-WILSON FD OWYHEE COUNTY PAYETTE CITY/RURAL FD FRUITLAND FD NEW PLYMOUTH FD PAYETTE COUNTY AMERICAN FALLS FD ROCKLAND RURAL FD (No Activity) AMERICAN FALLS RURAL FD	No report No report No report 88 No report 0 No report 8 No report 8 No report 8 16 9 3 3 3 3 No report 126 0 0 22	0 0 0 0 0 0 0 8 8 8 8 8 8 0 0 0 0 14	8 0 0 0 0 0 0 1 1 1 0 0 0	24 0 0 0 0 0 0 0 0 0 0 0 0 0 0 0 0 2 27 7 4 4 31 31 2 2 0 0 2 2	0 0 0 0 0 0 0 0 0 0 0 0 0 0 0 0 0 0 0	62 0 0 0 0 8 3	93 93 0 0 0 0 0 0 0 0 0 0 0 0 0 0 0 0 0	0 0 0 0 0 0 0 0 0 0 0 0 0 0 0 0 0 0 0	0 0 0 0 0 0 0 0 0 0 0 0 0 0 0 0 0 0	292 0 0 8 8 8 16 169 54 223 223 19 9 0 0 44	0.6% 0.0% 0.0% 0.0% 0.3% 0.1% 0.4% 0.0% 0.1%	\$ 1,565,530.00 \$ 1,565,530.00 \$ 33,000.00 \$ 1,250.00 \$ 1,250.00 \$ 1,250.00 \$ 34,250.00 \$ 34,250.00 \$ 1,187,910.00 \$ 295,726.00 \$ 1,483,636.00 \$ 33,000.00 \$ 34,250.00 \$ 5,726.00 \$ 5,72	6 0 0 0 0 0 0 0 0 0 0 0 0 0	0 0 0 0 0 0 0 0 0 0	0 0 0 0 1 0 1 0 1 0 0 0 0 0 0 0	0 0 0 0 0 0 0 0 0 0 0 0 0 0 0 0 0 0
79236 SHOSHONE CTY FPD #1-OSBURN 27 342 0 9 10 37 10 0 0 435 0.9% \$ 101,540.00 1 0 <t< td=""><td>69306 69311 69333 69 71301 71301 73336 73334 73338 73338 73338 73342 73342 73342 75301 75301 75302 75303 75302 75303 75302 775306 777306</td><td>LAPWAI FD CULDESAC FD BIG CANYON FPD NEZ PERCE COUNTY ONEIDA COUNTY VFD ONEIDA COUNTY VFD ONEIDA COUNTY VFD ONEIDA COUNTY MARSING CITY FPD HOMEDALE FPD GRAND VIEW RURAL FD BRUNEAU FD MURPHY-REYNOLDS-WILSON FD OWYHEE COUNTY PAYETTE CITY/RURAL FD FRUITLAND FD NEW PLYMOUTH FD PAYETTE COUNTY AMERICAN FALLS FD ROCKLAND RURAL FD (No Activity) AMERICAN FALLS RURAL FD</td><td>No report No report No report 88 No report 0 No report 8 No report 8 No report 8 16 9 3 3 3 3 No report 126 0 0 22</td><td>0 0 0 0 0 0 0 8 8 8 8 8 8 0 0 0 0 14</td><td>8 0 0 0 0 0 0 1 1 1 0 0 0</td><td>24 0 0 0 0 0 0 0 0 0 0 0 0 0 0 0 0 2 27 7 4 4 31 31 2 2 0 0 2 2</td><td>0 0 0 0 0 0 0 0 0 0 0 0 0 0 0 0 0 0 0</td><td>62 0 0 0 0 8 3</td><td>93 93 0 0 0 0 0 0 0 0 0 0 0 0 0 0 0 0 0</td><td>0 0 0 0 0 0 0 0 0 0 0 0 0 0 0 0 0 0 0</td><td>0 0 0 0 0 0 0 0 0 0 0 0 0 0 0 0 0 0</td><td>292 0 0 8 8 8 16 169 54 223 223 19 9 0 0 44</td><td>0.6% 0.0% 0.0% 0.0% 0.3% 0.1% 0.4% 0.0% 0.1%</td><td>\$ 1,565,530.00 \$ 1,565,530.00 \$ 33,000.00 \$ 1,250.00 \$ 1,250.00 \$ 1,250.00 \$ 34,250.00 \$ 34,250.00 \$ 1,187,910.00 \$ 295,726.00 \$ 1,483,636.00 \$ 33,000.00 \$ 34,250.00 \$ 5,726.00 \$ 5,72</td><td>6 0 0 0 0 0 0 0 0 0 0 0 0 0</td><td>0 0 0 0 0 0 0 0 0 0</td><td>0 0 0 0 1 0 1 0 1 0 0 0 0 0 0 0</td><td>0 0 0 0 0 0 0 0 0 0 0 0 0 0 0 0 0 0 0</td></t<>	69306 69311 69333 69 71301 71301 73336 73334 73338 73338 73338 73342 73342 73342 75301 75301 75302 75303 75302 75303 75302 775306 777306	LAPWAI FD CULDESAC FD BIG CANYON FPD NEZ PERCE COUNTY ONEIDA COUNTY VFD ONEIDA COUNTY VFD ONEIDA COUNTY VFD ONEIDA COUNTY MARSING CITY FPD HOMEDALE FPD GRAND VIEW RURAL FD BRUNEAU FD MURPHY-REYNOLDS-WILSON FD OWYHEE COUNTY PAYETTE CITY/RURAL FD FRUITLAND FD NEW PLYMOUTH FD PAYETTE COUNTY AMERICAN FALLS FD ROCKLAND RURAL FD (No Activity) AMERICAN FALLS RURAL FD	No report No report No report 88 No report 0 No report 8 No report 8 No report 8 16 9 3 3 3 3 No report 126 0 0 22	0 0 0 0 0 0 0 8 8 8 8 8 8 0 0 0 0 14	8 0 0 0 0 0 0 1 1 1 0 0 0	24 0 0 0 0 0 0 0 0 0 0 0 0 0 0 0 0 2 27 7 4 4 31 31 2 2 0 0 2 2	0 0 0 0 0 0 0 0 0 0 0 0 0 0 0 0 0 0 0	62 0 0 0 0 8 3	93 93 0 0 0 0 0 0 0 0 0 0 0 0 0 0 0 0 0	0 0 0 0 0 0 0 0 0 0 0 0 0 0 0 0 0 0 0	0 0 0 0 0 0 0 0 0 0 0 0 0 0 0 0 0 0	292 0 0 8 8 8 16 169 54 223 223 19 9 0 0 44	0.6% 0.0% 0.0% 0.0% 0.3% 0.1% 0.4% 0.0% 0.1%	\$ 1,565,530.00 \$ 1,565,530.00 \$ 33,000.00 \$ 1,250.00 \$ 1,250.00 \$ 1,250.00 \$ 34,250.00 \$ 34,250.00 \$ 1,187,910.00 \$ 295,726.00 \$ 1,483,636.00 \$ 33,000.00 \$ 34,250.00 \$ 5,726.00 \$ 5,72	6 0 0 0 0 0 0 0 0 0 0 0 0 0	0 0 0 0 0 0 0 0 0 0	0 0 0 0 1 0 1 0 1 0 0 0 0 0 0 0	0 0 0 0 0 0 0 0 0 0 0 0 0 0 0 0 0 0 0
PRICHARD/ MURRAY VFD 1 0	69306 69311 69333 69 71301 71301 73336 73336 73336 73338 73340 73338 73340 73332 75301 75302 75303 75 75303 75 75303 75 77306 77306 77300 77300 77300	LAPWAI FD CULDESAC FD BIG CANYON FPD NEZ PERCE COUNTY ONEIDA COUNTY VFD ONEIDA COUNTY VFD ONEIDA COUNTY VFD ONEIDA COUNTY MARSING CITY FPD HOMEDALE FPD GRAND VIEW RURAL FD BRUNEAU FD MURPHY-REVNOLDS-WILSON FD OWHEE COUNTY PAYETTE CITY/RURAL FD FRUITLAND FD NEW PLYMOUTH FD PAYETTE COUNTY AMERICAN FALLS FD ROCKLAND RURAL FD (No Activity) AMERICAN FALLS RURAL FD POWER COUNTY	No report No report No report 88 No report No report No report 8 No report 8 16 9 3 3 3 3 No report 126 12 0 22 34	0 0 0 0 0 0 0 0 0 0 0 0 0 0 0 0 0 0 0	8 0 0 0 0 0 0 1 1 1 1 1 0 0 0 0 0	24 0 0 0 0 0 0 0 0 0 0 0 0 0 0 0 0 0 0 0	0 0 0 0 0 0 0 0 0 0 0 0 0 0 0 0 0 0 0	62 0 0 0 0 0 0 0 0 0 0 0 0 0 0 0 0 0 0 0	93 93 0 0 0 0 0 0 0 0 0 0 0 0 0 0 0 0 0	0 0 0 0 0 0 0 0 0 0 0 0 0 0 0 0 0 0 0	0 0 0 0 0 0 0 0 0 0 0 0 0 0 0 0 0 0	292 0 0 8 8 16 9 54 223 223 19 0 0 44 4 63	0.6% 0.0% 0.0% 0.0% 0.1% 0.4% 0.4% 0.0% 0.1%	\$ 1,565,530.00 \$ 1,565,530.00 \$ 33,000.00 \$ 1,250.00 \$ 1,250.00 \$ 34,250.00 \$ 1,187,910.00 \$ 295,726.00 \$ 1,483,636.00 \$ 1,483,636.00 \$ 33,000.00 \$ 594,000.00	6 0 0 0 0 0 0 0 0 0 0 0 0 0	0 0 0 0 0 0 0 0 0 0	0 0 0 0 1 1 0 1 1 1 0 0 0 0 0 0 0 0 0 0	0 0 0 0 0 0 0 0 0 0 0 0 0 0 0 0 0 0 0
79310 ST JOE VALLEY FPD No report Image: Constraint of the second se	69306 69311 69333 69 71301 71301 73336 73334 73336 73334 73334 73334 73340 73342 73340 73342 75301 75301 75500 75500 75500 75500 75500 77500 77500 77500 77500 777300 777300 777300 777300 777300	LAPWAI FD CULDESAC FD BIG CANYON FPD NEZ PERCE COUNTY ONEIDA COUNTY VFD ONEIDA COUNTY VFD ONEIDA COUNTY VFD ONEIDA COUNTY MARSING CITY FPD HOMEDALE FPD GRAND VIEW RURAL FD BRUNEAU FD MURPHY-REYNOLDS-WILSON FD OWHEE COUNTY PAYETTE CITY/RURAL FD FAUITLAND FD NEW PLYMOUTH FD PAYETTE COUNTY AMERICAN FALLS FD ROCKLAND RURAL FD (No Activity) AMERICAN FALLS RURAL FD POWER COUNTY SHOSHONE FPD #2 - KELLOGG	No report No report No report 88 No report 0 No report 8 No report 8 No report 8 No report 12 0 0 22 34 75	0 0 0 0 0 0 0 0 0 0 0 0 14 14 14	8 0 0 0 0 0 0 1 1 1 1 0 0 0 0 0 0 0 0 0	24 0 0 0 0 0 0 0 0 0 0 2 7 4 31 31 2 2 0 0 2 2 4 4 32	16 0 0 0 0 0 0 0 19 4 23 23 23 0 0 0 0 0 0 0 0 0 0 0 0 0 0 0	62 0 0 0 0 0 0 0 0 0 0 0 0 0 0 0 0 0 0 0	93 93 0 0 0 0 0 0 0 0 0 0 0 0 0 0 0 0 0	0 0 0 0 0 0 0 0 0 0 0 0 0 0 0 0 0 0 0	0 0 0 0 0 0 0 0 0 0 0 0 0 0 0 0 0 0 0	292 0 0 8 8 8 16 169 54 54 223 223 223 223 223 223 223 223 223 22	0.6% 0.0% 0.0% 0.0% 0.1% 0.4% 0.1% 0.1% 0.1%	\$ 1,565,530.00 \$ 1,565,530.00 \$ 33,000.00 \$ 1,250.00 \$ 1,250.00 \$ 34,250.00 \$ 34,250.00 \$ 34,250.00 \$ 34,250.00 \$ 34,250.00 \$ 34,250.00 \$ 34,250.00 \$ 34,250.00 \$ 354,000.00 \$ 594,000.00 \$ 365,165.00	6 0 0 0 0 0 0 0 0 0 0 0 0 0	0 0 0 0 0 0 0 0 0 0 0 0 0 0 0	0 0 0 0 0 1 1 0 1 1 0 0 0 0 0 0 0 0 0 0	0 0 0 0 0 0 0 0 0 0 0 0 0 0 0 0 0 0 0
79316 SHOSHONE FPD #3 - MULLAN No report	69306 69311 69333 69 71301 71301 73336 73334 73338 73334 73338 73334 73334 73332 75301 75301 75303 75501 75503 75503 77500 77500 77500 77500 77500 77700 77700 77700 77700 779234 79234	LAPWAI FD CULDESAC FD BIG CANYON FPD NEZPERCE COUNTY ONEIDA COUNTY VFD ONEIDA COUNTY VFD ONEIDA COUNTY VFD ONEIDA COUNTY MARSING CITY FPD HOMEDALE FPD GRAND VIEW RURAL FD BRUNEAU FD MURPHY-REYNOLDS-WILSON FD OWYHEE COUNTY PAYETTE CITY/RURAL FD FRUITLAND FD NEW PLYMOUTH FD PAYETTE COUNTY AMERICAN FALLS FD ROCKLAND RURAL FD (No Activity) AMERICAN FALLS FD ROCKLAND RURAL FD POWER COUNTY SHOSHONE FPD #2 - KELLOGG SHOSHONE CTY FPD #1- OSBURN	No report No report No report No report 0 0 No report No report 8 No report 8 16 93 333 No report 126 0 222 34	0 0 0 0 0 0 0 0 0 0 0 0 0 0 0 0 14 14 14 2 3422	8 0 0 0 0 0 0 1 1 1 1 0 0 0 0 0 0 0 0 0	24 0 0 0 0 0 0 0 0 0 0 0 0 0 0 0 0 0 0 0	16 16 0 0 0 0 0 0 0 0 0 0 0 0 0	62 0 0 0 0 0 0 0 0 0 0 0 0 0 0 0 0 0 0 0	93 93 0 0 0 0 0 0 0 0 0 0 0 0 0 0 0 0 0	0 0 0 0 0 0 0 0 0 0 0 0 0 0 0 0 0 0 0	0 0 0 0 0 0 0 0 0 0 0 0 0 0 0 0 0 0 0	292 0 0 8 8 8 16 169 54 223 223 223 19 0 0 44 4 63 716 435	0.6% 0.0% 0.0% 0.0% 0.1% 0.4% 0.1% 0.1% 0.1%	\$ 1,565,530.00 \$ 1,565,530.00 \$ 33,000.00 \$ 1,250.00 \$ 1,250.00 \$ 34,250.00 \$ 34,250.00 \$ 1,187,910.00 \$ 295,726.00 \$ 1,483,636.00 \$ 1,483,636.00 \$ 33,000.00 \$ 33,000.00 \$ 33,000.00 \$ 1,483,636.00 \$ 33,000.00 \$ 1,483,636.00 \$ 1,483,636.0	6 0 0 0 0 0 0 0 0 0 0 0 0 0	0 0 0 0 0 0 0 0 0 0 0 0 0 0 0 0	0 0 0 0 0 0 1 1 0 1 1 0 0 0 0 0 0 0 0 0	0 0 0 0 0 0 0 0 0 0 0 0 0 0 0 0 0 0 0
	69306 69311 69331 693 71301 71301 71301 73336 73340 73342 73342 73342 73342 73342 73342 75301 75302 75302 75302 75302 77302 77306 777306 777306 777306 777306 777306 777306 777306 777306 777306 777306 777306 777306 777306 777306 777306 777306 777306 777307 777306 777306 777307 777307 777307 777307 777307 777307 777307 777307 777307 777307 777307 777307 777307 777307 777307 777307 777307 777307 777307 777307 777307 777307 777307 777307 777307 777307 777307 777307 777307 777307 777307 777307 777307 777307 777307 777307 777307 777307 777307 777307 777307 777307 777307 777307 777307 777307 777307 777307 777307 777307 777307 777307 777307 777307 777307 777307 777307 777307 777307 777307 777307 777307 777307 777307 777307 777307 777307 777307 777307 777307 777307 777307 777307 777307 777307 77777 77777 77777 77777 77777 77777 77777 777777 777777 77777777	LAPWAI FD CULDESAC FD BIG CANYON FPD NEZ PERCE COUNTY ONEIDA COUNTY VFD ONEIDA COUNTY VFD ONEIDA COUNTY MARSING CITY FPD HOMEDALE FPD GRAND VIEW RURAL FD BRUNEAU FD MURPHY-REYNOLDS-WILSON FD OWYHEE COUNTY PAYETTE CITY/RURAL FD FRUITLAND FD NEW PLYMOUTH FD PAYETTE COUNTY AMERICAN FALLS FD ROCKLAND RURAL FD (No Activity) AMERICAN FALLS FD ROCKLAND RURAL FD (No Activity) AMERICAN FALLS FD ROCKLAND RURAL FD (No Activity) SHOSHONE FPD #2 - KELLOGG SHOSHONE CTY FPD #1- OSBURN PRICHARD/ MURRAY VFD	No report No report No report 0 0 No report No report No report 8 Not report 8 16 9 3 3 No report 126 0 22 344 75 277	0 0 0 0 0 0 0 0 0 0 0 0 0 0 0 0 14 14 14 2 3422	8 0 0 0 0 0 0 1 1 1 1 0 0 0 0 0 0 0 0 0	24 0 0 0 0 0 0 0 0 0 0 0 0 0 0 0 0 0 0 0	16 16 0 0 0 0 0 0 0 0 0 0 0 0 0	62 0 0 0 0 0 0 0 0 0 0 0 0 0 0 0 0 0 0 0	93 93 0 0 0 0 0 0 0 0 0 0 0 0 0 0 0 0 0	0 0 0 0 0 0 0 0 0 0 0 0 0 0 0 0 0 0 0	0 0 0 0 0 0 0 0 0 0 0 0 0 0 0 0 0 0 0	292 0 0 8 8 8 16 169 54 223 223 223 19 0 0 44 4 63 716 435	0.6% 0.0% 0.0% 0.0% 0.1% 0.4% 0.1% 0.1% 0.1%	\$ 1,565,530.00 \$ 1,565,530.00 \$ 33,000.00 \$ 1,250.00 \$ 1,250.00 \$ 34,250.00 \$ 34,250.00 \$ 1,187,910.00 \$ 295,726.00 \$ 1,483,636.00 \$ 1,483,636.00 \$ 33,000.00 \$ 33,000.00 \$ 33,000.00 \$ 1,483,636.00 \$ 33,000.00 \$ 1,483,636.00 \$ 1,483,636.0	6 0 0 0 0 0 0 0 0 0 0 0 0 0	0 0 0 0 0 0 0 0 0 0 0 0 0 0 0 0	0 0 0 0 0 0 1 1 0 1 1 0 0 0 0 0 0 0 0 0	0 0 0 0 0 0 0 0 0 0 0 0 0 0 0 0 0 0 0
ן און 103 184 13 141 150 152 2.3% 466,705.00 2 0 0 0	69306 69311 69333 69 71301 71301 73336 73334 73334 73334 73334 73334 73334 73334 73334 73334 73334 73340 73334 73340 75301 75301 75302 75303 75502 75303 75502 77306 77306 77306 77306 77306 77306 77306 77324 79234 79236 79310	LAPWAI FD CULDESAC FD BIG CANYON FPD NEZ PERCE COUNTY ONEIDA COUNTY VFD ONEIDA COUNTY VFD ONEIDA COUNTY VFD ONEIDA COUNTY MARSING CITY FPD HOMEDALE FPD GRAND VIEW RURAL FD BRUNEAU FD MURPHY-REYNOLDS-WILSON FD OWYHEE COUNTY PAYETTE CITY/RURAL FD FAUITLAND FD NEW PLYMOUTH FD PAYETTE COUNTY AMERICAN FALLS FD ROCKLAND RURAL FD (No Activity) AMERICAN FALLS RURAL FD POWER COUNTY SHOSHONE FPD #2 - KELLOGG SHOSHONE FPD #2 - KELLOGG SHOSHONE FPD #2 - KELLOGG	No report No report No report 88 No report 0 No report No report 8 No report 8 No report 12 0 0 22 34 75 27 1 No report	0 0 0 0 0 0 0 0 0 0 0 0 0 0 0 0 14 14 14 2 3422	8 0 0 0 0 0 0 1 1 1 1 0 0 0 0 0 0 0 0 0	24 0 0 0 0 0 0 0 0 0 0 0 0 0 0 0 0 0 0 0	16 16 0 0 0 0 0 0 0 0 0 0 0 0 0	62 0 0 0 0 0 0 0 0 0 0 0 0 0 0 0 0 0 0 0	93 93 0 0 0 0 0 0 0 0 0 0 0 0 0 0 0 0 0	0 0 0 0 0 0 0 0 0 0 0 0 0 0 0 0 0 0 0	0 0 0 0 0 0 0 0 0 0 0 0 0 0 0 0 0 0 0	292 0 0 8 8 8 16 169 54 223 223 223 19 0 0 44 4 63 716 435	0.6% 0.0% 0.0% 0.0% 0.1% 0.4% 0.1% 0.1% 0.1%	\$ 1,565,530.00 \$ 1,565,530.00 \$ 33,000.00 \$ 1,250.00 \$ 1,250.00 \$ 34,250.00 \$ 34,250.00 \$ 1,187,910.00 \$ 295,726.00 \$ 1,483,636.00 \$ 1,483,636.00 \$ 33,000.00 \$ 33,000.00 \$ 33,000.00 \$ 1,483,636.00 \$ 33,000.00 \$ 1,483,636.00 \$ 1,483,636.0	6 0 0 0 0 0 0 0 0 0 0 0 0 0	0 0 0 0 0 0 0 0 0 0 0 0 0 0 0 0	0 0 0 0 0 0 1 1 0 1 1 0 0 0 0 0 0 0 0 0	0 0 0 0 0 0 0 0 0 0 0 0 0 0 0 0 0 0 0
	69306 69311 69333 69 71301 71301 73336 73334 73338 73338 73334 73338 73342 73340 75301 75302 75303 75503 75503 77306 77306 79234 793316	LAPWAI FD CULDESAC FD BIG CANYON FPD NEZ PERCE COUNTY ONEIDA COUNTY VFD ONEIDA COUNTY VFD ONEIDA COUNTY MARSING CITY FPD HOMEDALE FPD GRAND VIEW RURAL FD BRUNEAU FD MURPHY-REYNOLDS-WILSON FD OWYHEE COUNTY PAYETTE CITY/RURAL FD FRUITLAND FD NEW PLYMOUTH FD PAYETTE COUNTY AMERICAN FALLS FD ROCKLAND RURAL FD (No Activity) AMERICAN FALLS FD ROCKLAND RURAL FD POWER COUNTY SHOSHONE FPD #2 - KELLOGG SHOSHONE FPD #2 - KELLOGG SHOSHONE FPD #2 - MULLAN	No report No report No report 0 0 No report No report 8 16 16 9 3 3 3 No report 126 0 0 222 3 4 7 5 27 1 No report No report 126 0 0 221 127 0 0 0 221 12 0 0 0 221 12 0 0 0 221 12 0 0 0 22 12 10 0 0 12 12 0 0 0 12 12 0 0 0 12 12 0 0 0 12 12 12 12 12 12 12 12 12 12 12 12 12	0 0 0 0 0 0 0 0 0 0 0 0 0 0 0 14 14 14 2 342 0	8 0 0 0 0 0 0 0 0 0 0 0 0 0 0 0 0 0 0 0	24 0 0 0 0 0 0 0 0 0 0 2 2 7 4 31 31 31 2 2 9 0 0 2 2 4	16 0 0 0 0 0 0 0 0 0 0 0 0 0 0 0 0 0 0 0	62 0 0 0 0 0 0 0 0 0 0 0 0 0 0 0 0 0 0 0	93 0 0 0 0 0 0 0 0 0 0 0 0 0	0 0 0 0 0 0 0 0 0 0 0 0 0 0 0 0 0 0 0	0 0 0 0 0 0 0 0 0 0 0 0 0 0 0 0 0 0 0	292 292 0 0 0 8 8 8 169 54 223 223 19 0 0 44 63 11 11 11 11 11 11 11 11 11 1	0.6% 0.0% 0.0% 0.0% 0.3% 0.1% 0.4% 0.1% 0.1% 0.1% 0.1%	\$ 1,565,530.00 \$ 1,565,530.00 \$ 33,000.00 \$ 1,250.00 \$ 1,250.00 \$ 34,250.00 \$ 34,000.00 \$ 554,000.00 \$ 564,000.00 \$ 365,165.00 \$ 10,1540.00 \$ 30,001.00 \$ 564,000.00 \$ 30,001.00 \$ 594,000.00 \$ 30,001.00 \$ 594,000.00 \$ 594,	6 0 0 0 0 0 0 0 0 0 0 0 0 0	0 0 0 0 0 0 0 0 0 0 0 0 0 0 0 0		0 0 0 0 0 0 0 0 0 0 0 0 0 0 0 0 0 0 0

81334	TETON COUNTY FPD	41	0	2	17	3		15		0	91	0.2%		0	0	1	
81	TETON	41	0	2	17	3	13	15	0	0	91	0.2%	\$ 222,515.00	0	0	1	
33101	TWIN FALLS FD	177	142	2	743	56	231	156	0	5	1,512	3.0%		0	3	0	
	BUHL FD	69	8	1	23	6	19	21	0	0	147	0.3%	\$ 645,600.00	1	0	0	
33305	KIMBERLY CITY FD	6	1	1	3	3	7	9	0	0	30	0.1%	\$ 146,200.00	0	0	0	
	HANSEN CITY FD	1	1	0	0	0		1	0	0	6	0.0%	\$ 8,000.00	0	0	0	
33334	ROCK CREEK RURAL FD	25	28	0	10	5	39	4	0	0	111	0.2%	\$ 440,750.00	0	0	0	
33338	FILER FD	36	8	0	26	4	15	9	0	1	99	0.2%	\$ 154,510.00	0	0	0	
83340	CASTLEFORD FD	No report															
33349	SALMON TRACT VFD	No report															
83	TWIN FALLS COUNTY	314	188	4	805	74	314	200	0	6	1905	3.8%	\$ 3,170,880.00	1	3	0	
35302	CASCADE CITY FD	No report															
35304	DONNELLY FD	No report															
85334	CASCADE RURAL FPD	12	16	0	5	2	17	2	0	0	54	0.1%	\$ 69,000.00	0	0	0	
85339	MCCALL FPD	41	91	0	22	10		46	0	1	238	0.5%	\$ 217,200.00	0	0	0	
85340	HIGH VALLEY FPD	No report															
85359	STIBNITE FD	No report															
85	VALLEY COUNTY	53	107	0	27	12	17	48	0	1	292	0.6%	\$ 286,200.00	0	0	0	
37301	WEISER CITY FD	35	0	0	6	0	2	1	0	0	44	0.1%	\$ 52,300.00	0	0	0	
37330	CAMBRIDGE FD	6	0	0	0	0	0	0	0	0	6	0.0%		0	0	0	
87334	WEISER RURAL FD	No Report															
37336	MIDVALE FD	8	0	0	0	0	0	0	0	0	8	0.0%	\$ 3,000.00	0	0	0	
87	WASHINGTON COUNTY	49	0	0	6	0	2	1	0	0	58	0.1%	\$ 55,300.00	0	0	0	
	GRAND TOTALS*	6037	28843	142	3030	2267	4943	4411	19	132	49,824	100.0%	\$ 30,976,577.00	93	19	74	
' Tota	als may vary from tot	tals used	for su	mma	ry da	ta.											
	ded counties represe												• • •				

– Fire in Idaho 2002

Glossary

Actions Taken: The duties performed in relationship to the incident by the responding fire department personnel.

Aid Given: Mutual, automatic or other assistance provided by an outside fire department to another department or jurisdiction.

Alarm Time: The date and time when the fire department was notified of an incident.

Area of Fire Origin: The primary use of the area where the fire started.

Arrival Time: The date and time the fire department's first unit arrived on the scene of the incident.

Automatic Aid Given: Assistance given from an outside department to the jurisdictional fire department that was dispatched automatically based on a prior agreement.

Automatic Aid Received: Assistance received from an outside fire department to the jurisdictional department that was dispatched automatically based on a prior agreement.

Dollar Loss: The sum of the value of the property and contents lost as a result of the incident.

Duration: The time from the first unit arrival on scene to the last unit cleared from the scene and was available to take calls for service.

Equipment Involved in Ignition: The primary equipment item that provided the heat source for ignition.

Heat Source: The primary source of heat that ignited the first item involved in the fire.

Incident: Event or situation to which the fire department responded.

Item First Ignited: The object that was ignited by the primary source of heat.

Mutual Aid Given: Assistance given from an outside department at the request of the jurisdictional fire department.

Mutual Aid Received: Assistance received from an outside fire department at the request of the jurisdictional fire department.

Other Aid Given: Assistance provided by an outside department to a jurisdiction that does not have a fire department.

Primary Apparent Symptoms: The most obvious and severe injuries or medical complaints.

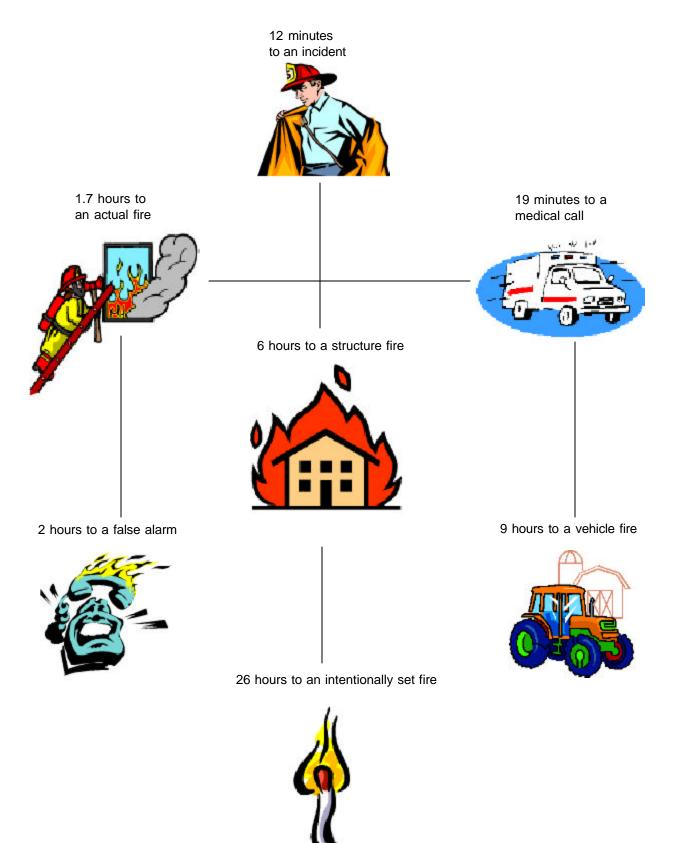
Procedures Used: The treatments attempted or performed on a patient by emergency personnel. **Property Use:** The specific use of the property involved in the incident.

Residential: Buildings where people live, including 1 and 2 family dwellings, multiple-unit dwellings, dormitories, prisons, etc.

Response Time: The time from the alarm to first arrival on scene.

Structures: Enclosed buildings or portable structures that are used as primary fixed structures (mobile homes, etc.)

Idaho's Fire Departments Respond Every:



Idaho State Fire Marshal 700 West State Street P. O. Box 83720 Boise, Idaho 83720-0043



A very special "thank you" to those who shared their expertise, data and pictures in the making of this report:

Idaho Fire Departments Office of State Fire Marshal Department of Insurance National Fire Information Council

Costs associated with this publication are available at the office of the Idaho State Fire Marshal. This report is available in electronic format through the Department of Insurance website: http:// www.doi.state.id.us